


Local Road

State Route

4WD

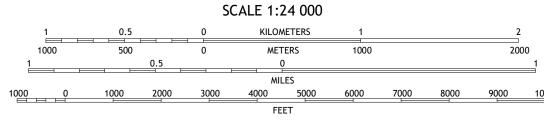
US Route



XV

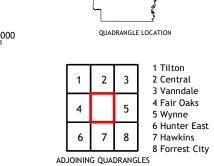
XU

Grid Zone Designation



CONTOUR INTERVAL 5 FEET NORTH AMERICAN VERTICAL DATUM OF 1988

This map was produced to conform with the National Geospatial Program US Topo Product Standard, 2011. A metadata file associated with this product is draft version 0.6.18



ARKANSAS

Secondary Hwy

Interstate Route