


900 34°22'30" 34°22'30" 491 497 490 980 000 FEET ⁴96 2'30" 498 ⁴99^{000m}E 489 492 493 494 495 5' 93°07'30" 93°00'



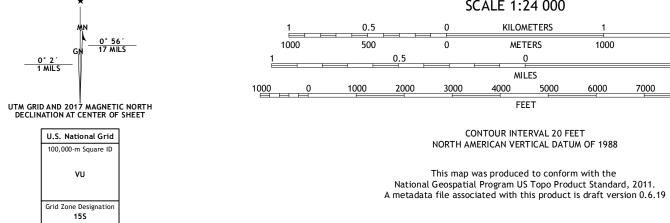
This map is not a legal document. Boundaries may be generalized for this map scale. Private lands within government reservations may not be shown. Obtain permission before entering private lands. ...NAIP, December 2015 Imagery... Roads... Names.. Hydrography....

 Boundaries
 Multiple sources; see metadata file
 1972 - 2016

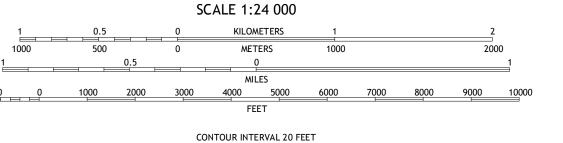
 Public Land Survey System
 BLM, 2015
 BLM, 2015

 Wetlands
 FWS National Wetlands Inventory 1977 - 2014

Contours.....



0° 2′ 1 MILS





ARKANSAS



HOT SPRINGS SOUTH, AR

2017

NSN. 76430163524K21195