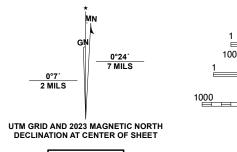


Produced by the United States Geological Survey

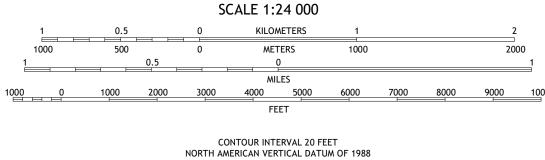
North American Datum of 1983 (NAD83) World Geodetic System of 1984 (WGS84). Projection and 1 000-meter grid:Universal Transverse Mercator, Zone 15S

This map is not a legal document. Boundaries may be

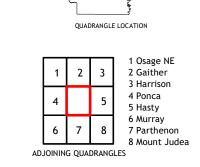
entering private lands.



Grid Zone Designation 15S



This map was produced to conform with the National Geospatial Program US Topo Product Standard.



ARKANSAS

