



Produced by the United States Geological Survey North American Datum of 1983 (NAD83) World Geodetic System of 1984 (WGS84). Projection and 1 000-meter grid:Universal Transverse Mercator, Zone 15S This map is not a legal document. Boundaries may be generalized for this map scale. Private lands within government reservations may not be shown. Obtain permission before entering private lands.NAIP, July 2017 - November 2017
U.S. Census Bureau, 2017
......GNIS, 1980 - 2020 Imagery... Roads..... Names.... Hydrography......National Hydrography Dataset, 1899 - 2018

Contours..........National Elevation Dataset, 2018

Boundaries.......Multiple sources; see metadata file 2018 - 2019

Public Land Survey System.........BLM, 2018

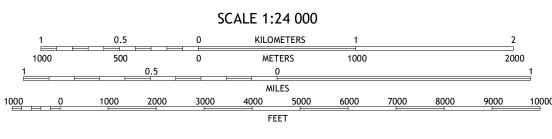
Wetlands.....FWS National Wetlands Inventory 1983



WU

Grid Zone Designati 15S

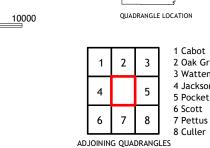
XU




CONTOUR INTERVAL 5 FEET
NORTH AMERICAN VERTICAL DATUM OF 1988

This map was produced to conform with the National Geospatial Program US Topo Product Standard, 2011.

A metadata file associated with this product is draft version 0.6.18





ROAD CLASSIFICATION

US Route

Secondary Hwy

Interstate Route

Ramp

Local Connector ——

State Route

Local Road

4WD