7.5-MINUTE SERIES






Produced by the United States Geological Survey North American Datum of 1983 (NAD83) World Geodetic System of 1984 (WGS84). Projection and 1 000-meter grid:Universal Transverse Mercator, Zone 15S This map is not a legal document. Boundaries may be generalized for this map scale. Private lands within government reservations may not be shown. Obtain permission before entering private lands. Imagery... Roads..... ...NAIP, October 2017 - November 2017 U.S. Census Bureau, 2016 - 2017 ......GNIS, 1980 - 2020 Names.... ......National Hydrography Dataset, 1899 - 2019
......National Elevation Dataset, 2018
burces; see metadata file 2018 - 2019
.......BLM, 2018 Hydrography..... ......Multiple sources; see metadata file 2018 Contours...... Boundaries.....

National

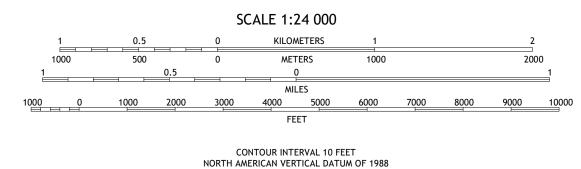
Wetlands

Public Land Survey System..... Wetlands.....FWS Nation



WU

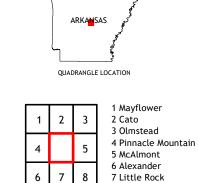
Grid Zone Designati 15S



This map was produced to conform with the

National Geospatial Program US Topo Product Standard, 2011.

A metadata file associated with this product is draft version 0.6.18



ADJOINING QUADRANGLES

8 Sweet Home

ROAD CLASSIFICATION

US Route

Secondary Hwy

Interstate Route

Local Connector ——

State Route

Local Road

4WD