


Imagery... Roads.....

Names....

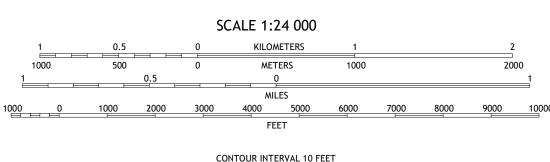
Hydrography.....

Contours...... Boundaries.....



WT

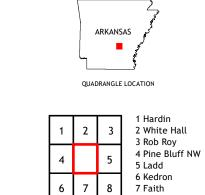
Grid Zone Designati 15S



NORTH AMERICAN VERTICAL DATUM OF 1988

This map was produced to conform with the National Geospatial Program US Topo Product Standard, 2011.

A metadata file associated with this product is draft version 0.6.18



ADJOINING QUADRANGLES

8 Pinebergen

