




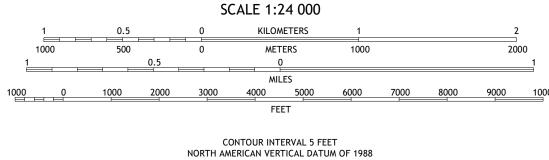
Public Land Survey System.....BLM,
Wetlands.....FWS National Wetlands Inventory 1983 -

Wetlands.....

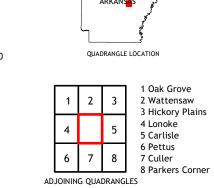


XU

Grid Zone Designation 15S



This map was produced to conform with the National Geospatial Program US Topo Product Standard, 2011. A metadata file associated with this product is draft version 0.6.18



Local Connector _____

Local Road