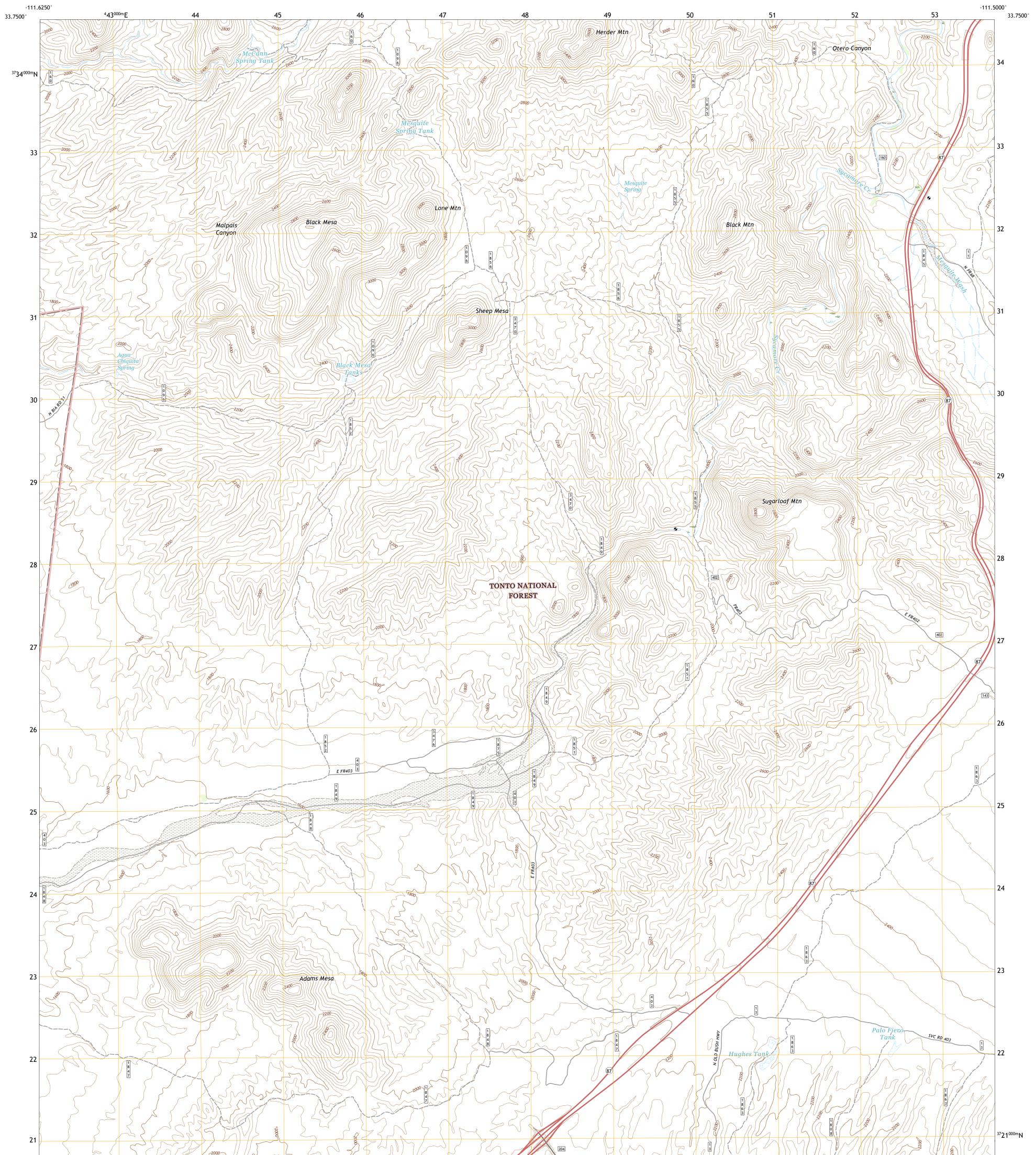


U.S. DEPARTMENT OF THE INTERIOR U.S. GEOLOGICAL SURVEY



UTS STATE


ADAMS MESA QUADRANGLE ARIZONA - MARICOPA COUNTY 7.5-MINUTE SERIES

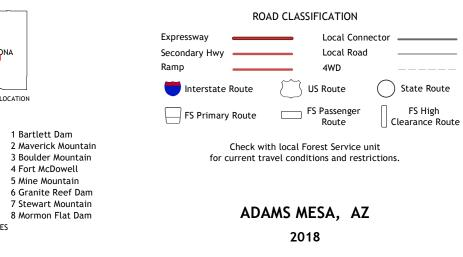




Produced by the United States Geological Survey North American Datum of 1983 (NAD83) World Geodetic System of 1984 (WGS84). Projection and 1 000-meter grid:Universal Transverse Mercator, Zone 12S This map is not a legal document. Boundaries may be generalized for this map scale. Private lands within government reservations may not be shown. Obtain permission before entering private lands.

Imagery......NAIP, May 2015 - October 2015 Roads.....U.S. Census Bureau, 2018 Roads within US Forest Service Lands......FSTopo Data with limited Forest Service updates, 2014 - 2018 Names......GNIS, 1980 - 2011 Hydrography.....National Hydrography Dataset, 2005 Contours.....National Elevation Dataset, 2003 Boundaries.....Multiple sources; see metadata file 2016 - 2017 Public Land Survey System......BLM, 2017 Wetlands.....BLM, 2017





NSN. 76430163524K155