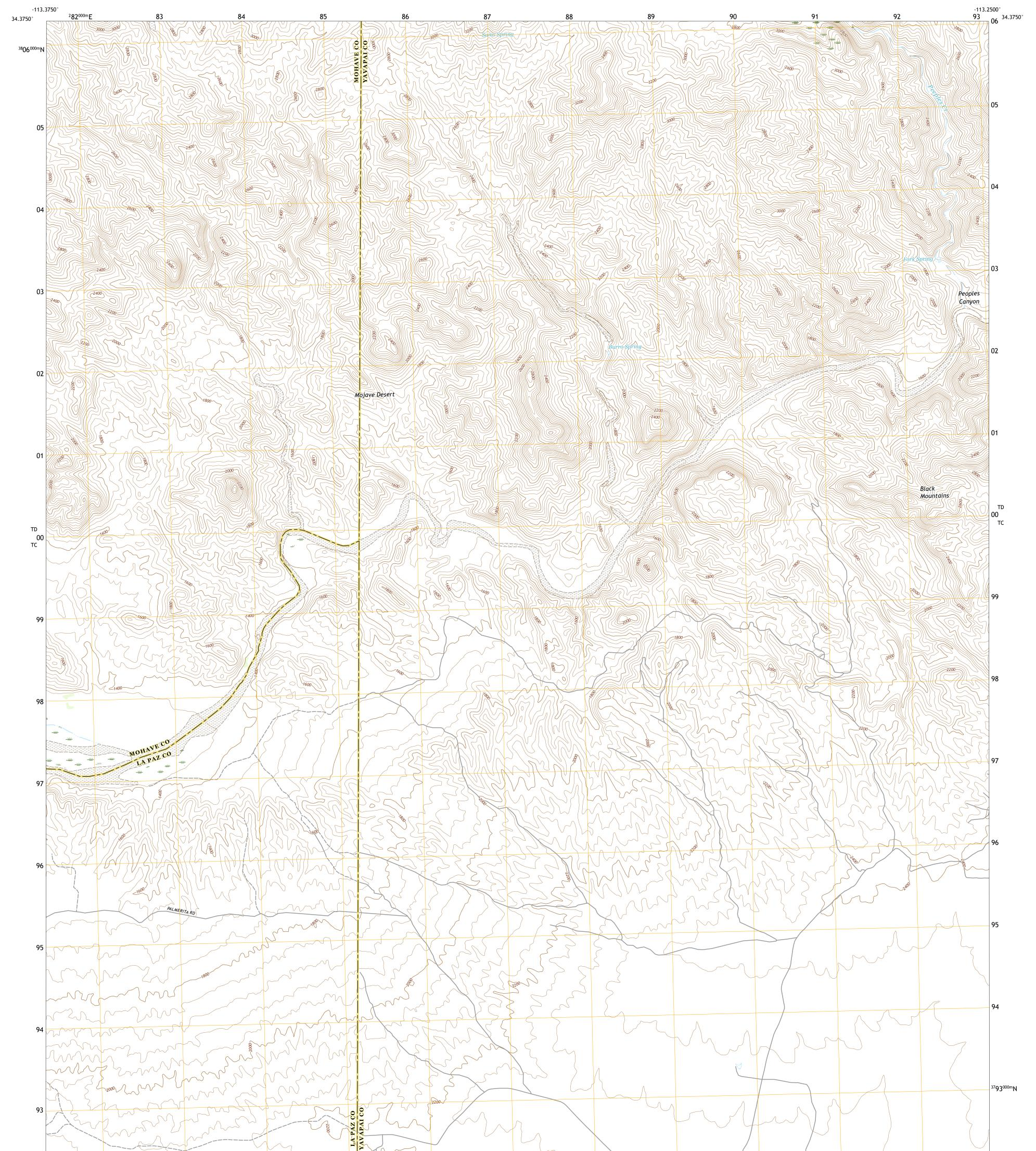



U.S. DEPARTMENT OF THE INTERIOR U.S. GEOLOGICAL SURVEY



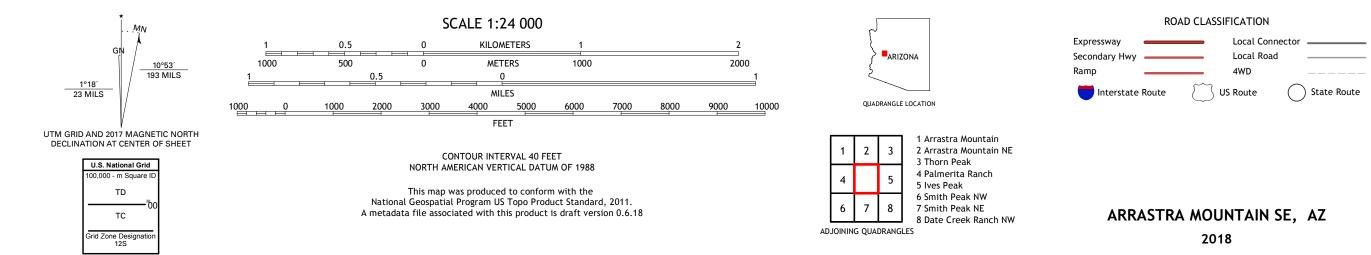
ARRASTRA MOUNTAIN SE QUADRANGLE ARIZONA 7.5-MINUTE SERIES





Produced by the United States Geological Survey North American Datum of 1983 (NAD83) World Geodetic System of 1984 (WGS84). Projection and 1 000-meter grid:Universal Transverse Mercator, Zone 12S This map is not a legal document. Boundaries may be generalized for this map scale. Private lands within government reservations may not be shown. Obtain permission before entering private lands.

Imagery......NAIP, May 2015 - August 2015Roads......U.S.Census Bureau, 2018Names......GNIS, 1980 - 2011Hydrography.....National Hydrography Dataset, 2005 - 2012Contours.....National Elevation Dataset, 2002Boundaries.....Multiple sources; see metadata file 2015Public Land Survey System......BLM, 2017Wetlands.....FWS National Wetlands Inventory 1980



## NSN. 764301635441516