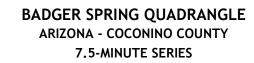
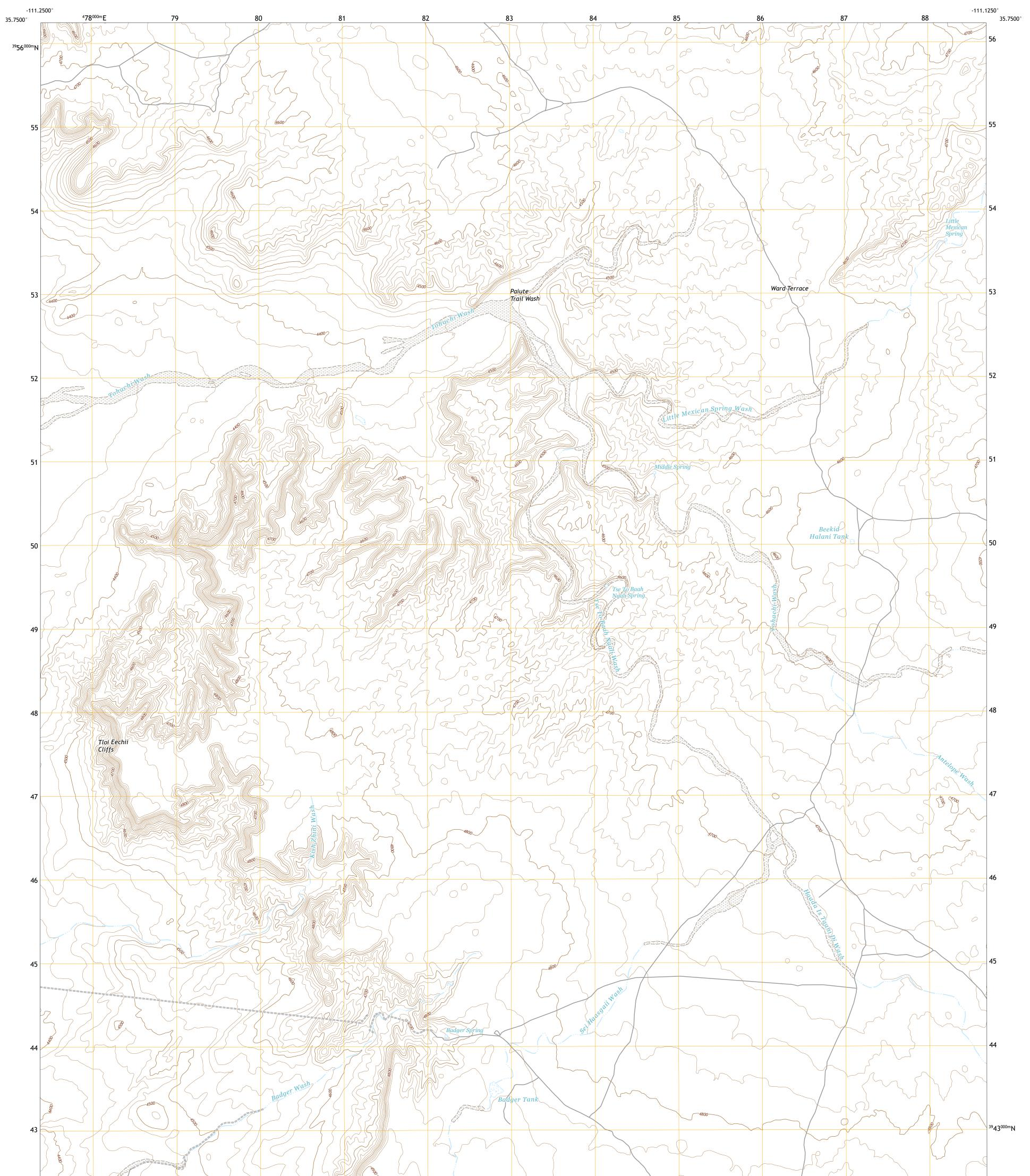



U.S. DEPARTMENT OF THE INTERIOR U.S. GEOLOGICAL SURVEY









Produced by the United States Geological Survey North American Datum of 1983 (NAD83) World Geodetic System of 1984 (WGS84). Projection and 1 000-meter grid:Universal Transverse Mercator, Zone 12S This map is not a legal document. Boundaries may be generalized for this map scale. Private lands within government reservations may not be shown. Obtain permission before entering private lands.

Imagery......NAIP, July 2019 - July 2019 Roads......ONIP, July 2019 - July 2019 Roads......ONIS, 1980 - 2011 Hydrography......GNIS, 1980 - 2011 Hydrography......GNIS, 1980 - 2011 Contours.....National Hydrography Dataset, 2004 - 2019 Contours.....National Elevation Dataset, 1999 Boundaries.....Multiple sources; see metadata file 2019 - 2021 Public Land Survey System......BLM, 2017 Wetlands......BLM, 2017

