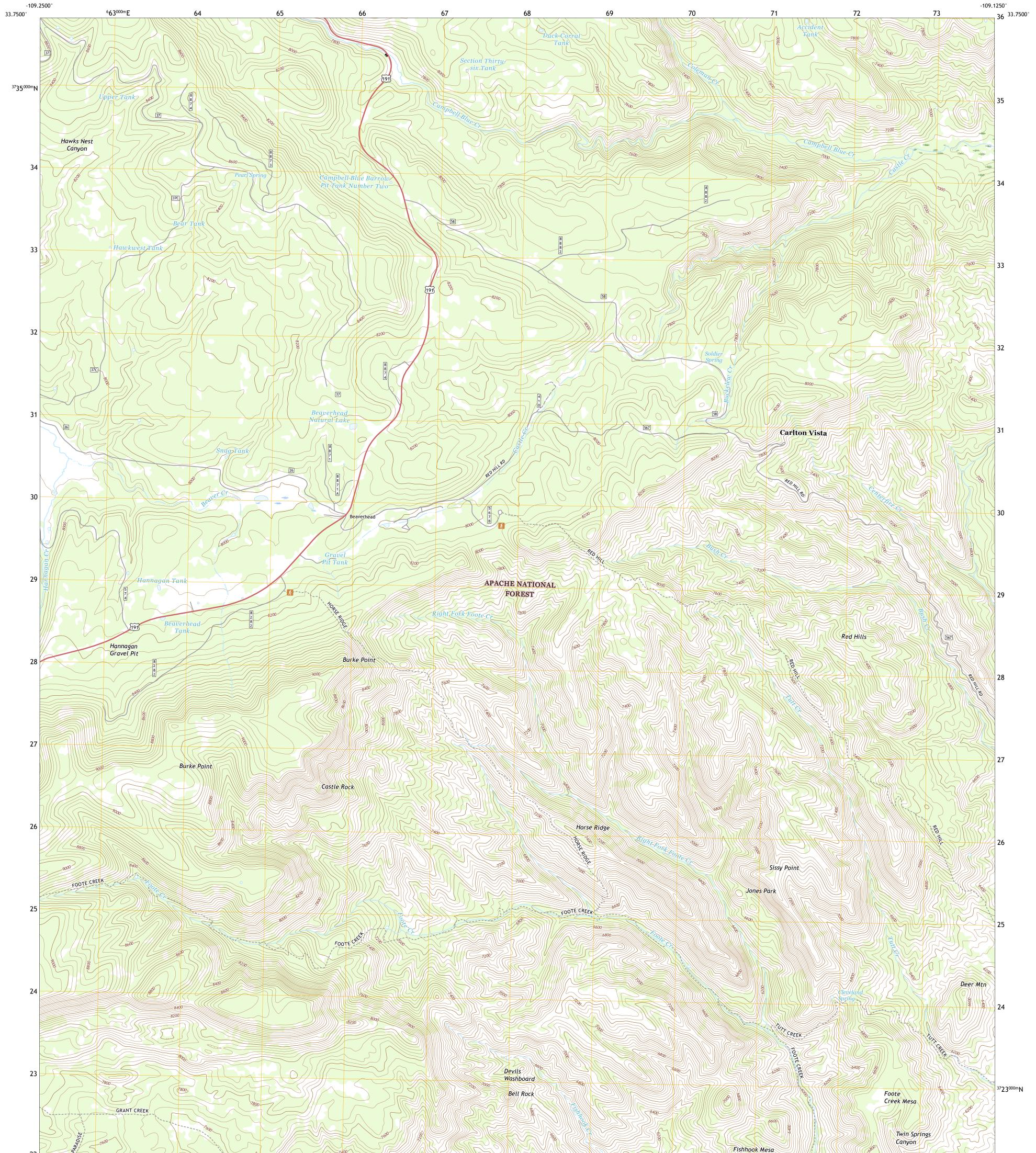
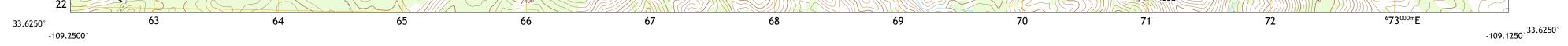


U.S. DEPARTMENT OF THE INTERIOR U.S. GEOLOGICAL SURVEY




BEAVERHEAD QUADRANGLE ARIZONA - GREENLEE COUNTY 7.5-MINUTE SERIES





Produced by the United States Geological Survey North American Datum of 1983 (NAD83) World Geodetic System of 1984 (WGS84). Projection and 1 000-meter grid:Universal Transverse Mercator, Zone 12S This map is not a legal document. Boundaries may be generalized for this map scale. Private lands within government reservations may not be shown. Obtain permission before entering private lands.

Imagery......NAIP, June 2015 - August 2015 Roads......NAIP, June 2015 - August 2015 Roads within US Forest Service Lands........FSTopo Data with limited Forest Service updates, 2018 Names.......GNIS, 1980 - 2011 Hydrography......GNIS, 1980 - 2011 Hydrography......National Hydrography Dataset, 2005 Contours.....Multiple sources; see metadata file 2016 - 2017 Public Land Survey System.......BLM, 2017 Wetlands......BLM, 2017





NSN. 76430163X24K2960