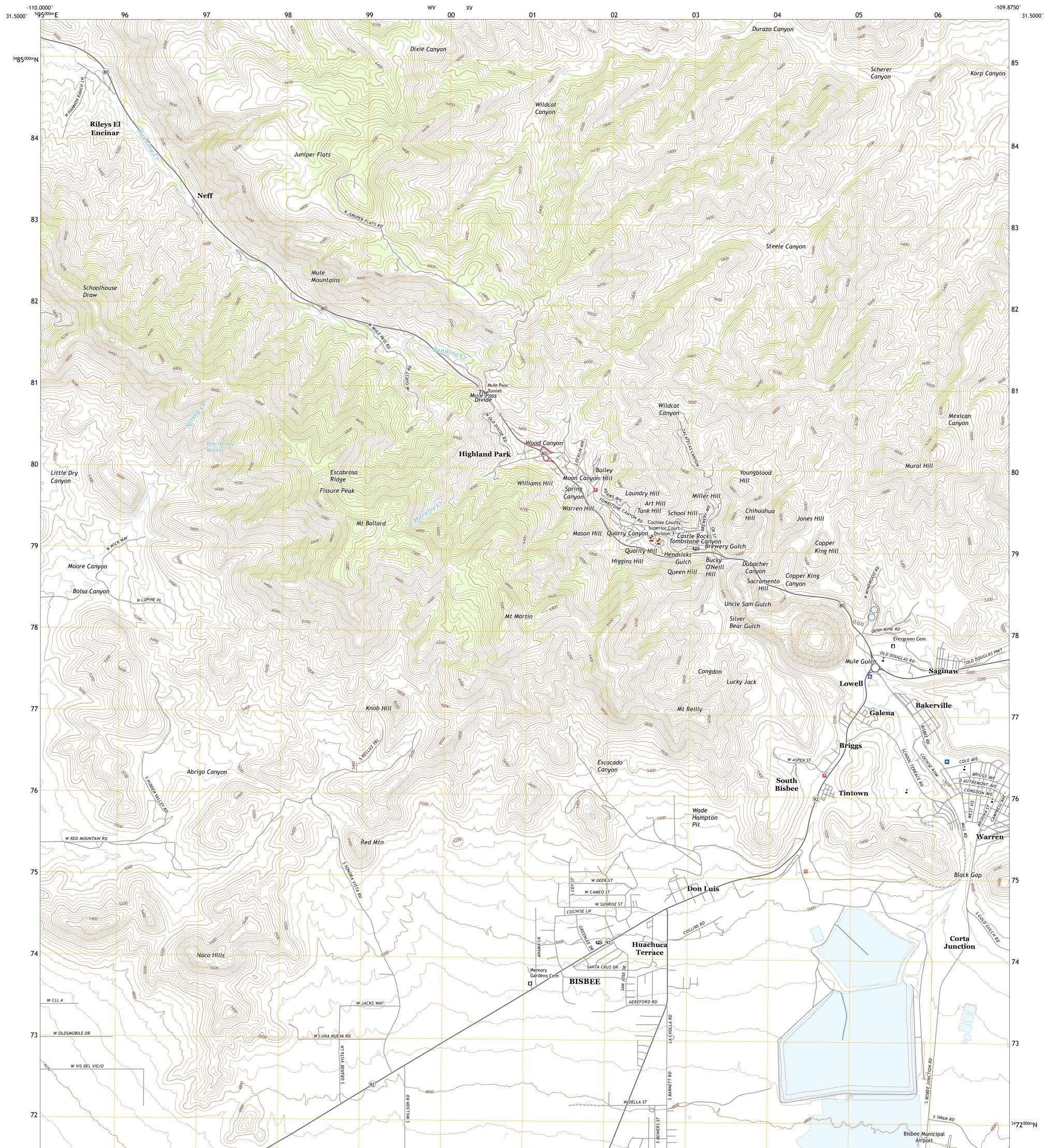



U.S. DEPARTMENT OF THE INTERIOR U.S. GEOLOGICAL SURVEY



BISBEE QUADRANGLE ARIZONA - COCHISE COUNTY 7.5-MINUTE SERIES

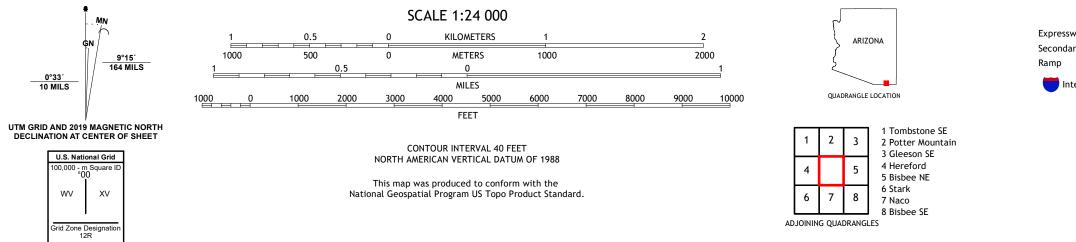




Produced by the United States Geological Survey North American Datum of 1983 (NAD83) World Geodetic System of 1984 (WGS84). Projection and 1 000-meter grid:Universal Transverse Mercator, Zone 12R This map is not a legal document. Boundaries may be generalized for this map scale. Private lands within government reservations may not be shown. Obtain permission before entering private lands.

......NAIP, June 2019 - June 2019 U.S. Census Bureau, 2016 - 2018GNIS, 1980 - 2021 Imagery.... Roads..... Names.... 0°33´ 10 MILS

WV





BISBEE, AZ 2021