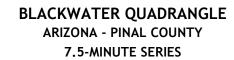
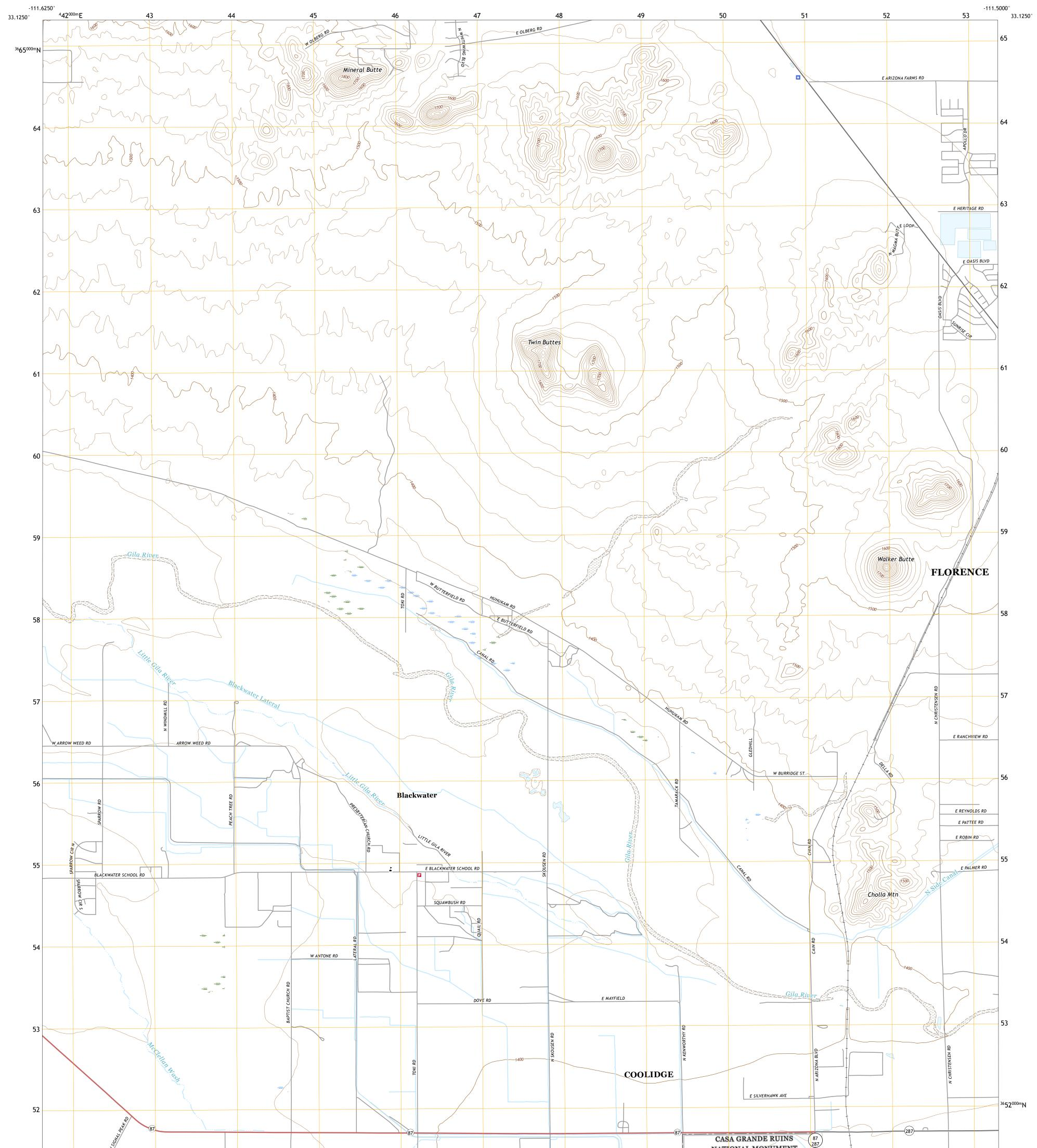


U.S. DEPARTMENT OF THE INTERIOR U.S. GEOLOGICAL SURVEY



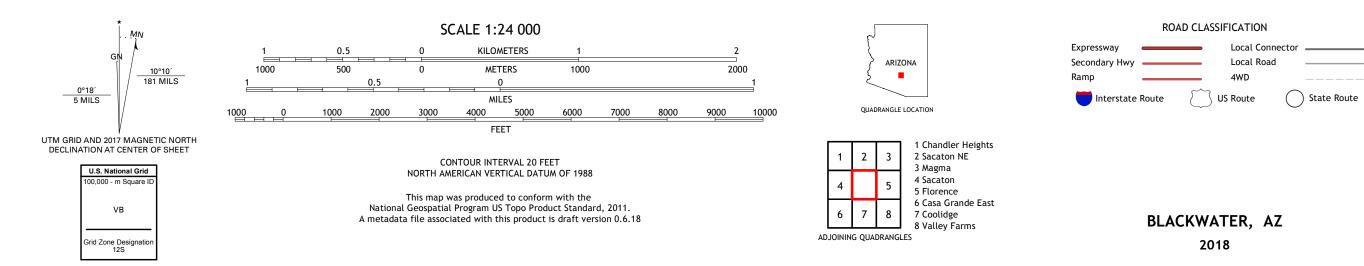






Produced by the United States Geological Survey North American Datum of 1983 (NAD83) World Geodetic System of 1984 (WGS84). Projection and 1 000-meter grid:Universal Transverse Mercator, Zone 12S This map is not a legal document. Boundaries may be generalized for this map scale. Private lands within government reservations may not be shown. Obtain permission before entering private lands.

Imagery......NAIP, May 2015 - October 2015 Roads......ORIS, 1980 - 2011 Hydrography......GNIS, 1980 - 2011 Hydrography......National Hydrography Dataset, 2004 - 2016 Contours.....National Elevation Dataset, 2002 - 2003 Boundaries.....Multiple sources; see metadata file 2016 - 2017 Public Land Survey System......BLM, 2017 Wetlands......BLM, 2017



NSN. 7 6 4 3 0 1 6 3 5 3 7 4 2 NGA REF NO. US GSX24 K 4 2 6 6