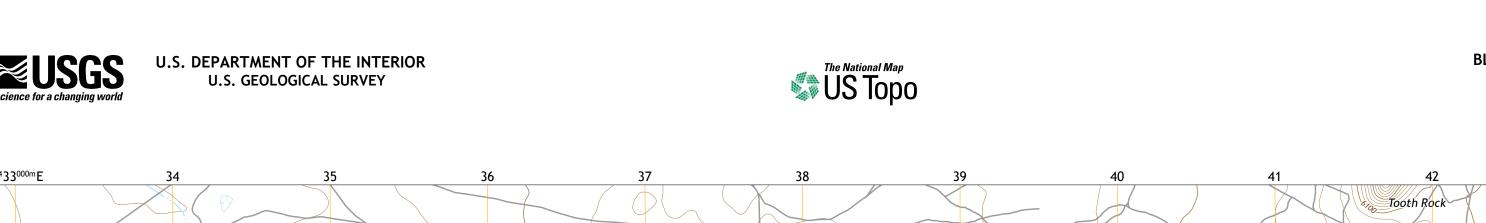
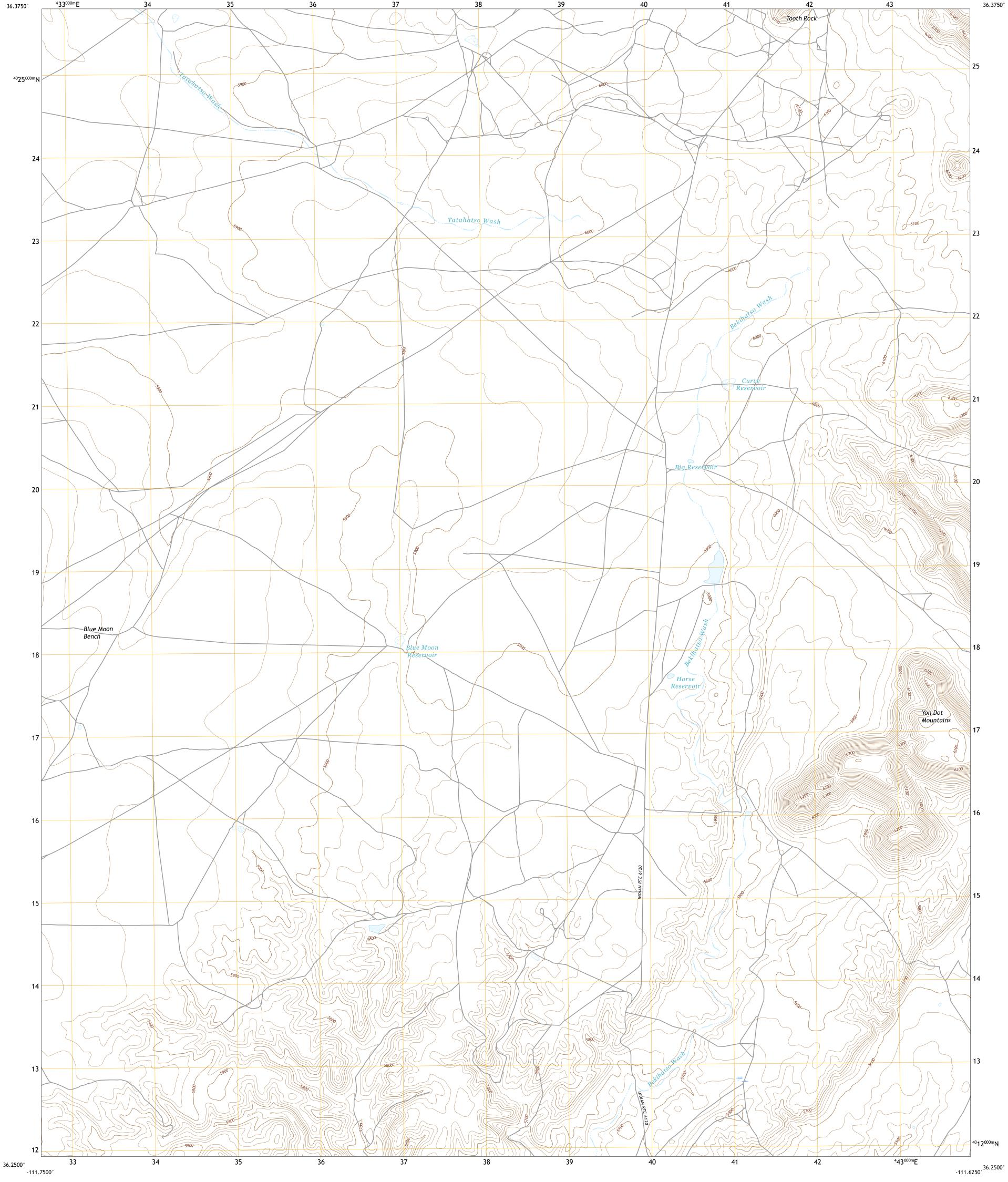


-111.6250°

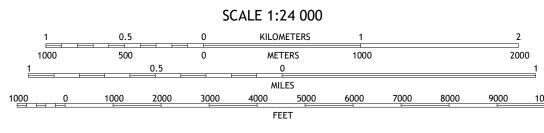






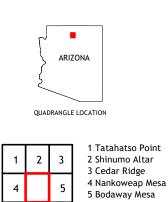


Grid Zone Designation



CONTOUR INTERVAL 20 FEET
NORTH AMERICAN VERTICAL DATUM OF 1988

This map was produced to conform with the
National Geospatial Program US Topo Product Standard.



ADJOINING QUADRANGLES

6 Cape Solitude 7 Salt Trail Canyon 8 Pillow Mountain

