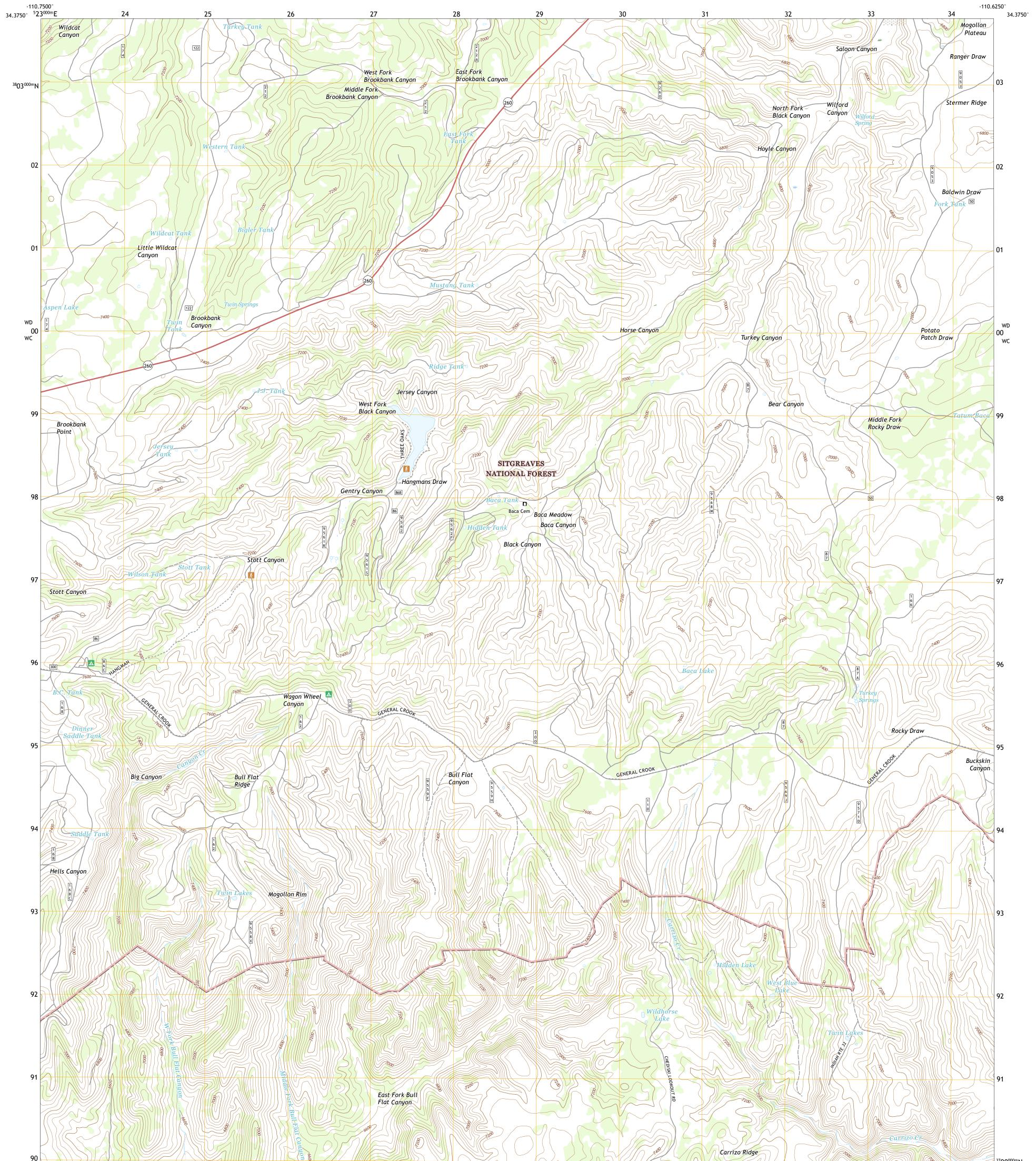


U.S. DEPARTMENT OF THE INTERIOR U.S. GEOLOGICAL SURVEY



USSI STRATE


BROOKBANK POINT QUADRANGLE ARIZONA - NAVAJO COUNTY 7.5-MINUTE SERIES

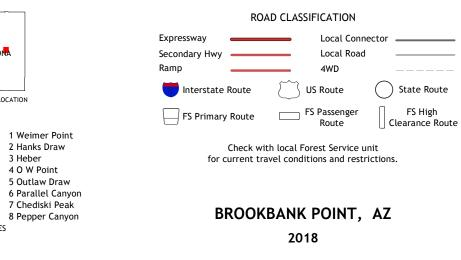




Produced by the United States Geological Survey North American Datum of 1983 (NAD83) World Geodetic System of 1984 (WGS84). Projection and 1 000-meter grid:Universal Transverse Mercator, Zone 12S This map is not a legal document. Boundaries may be generalized for this map scale. Private lands within government reservations may not be shown. Obtain permission before entering private lands.

.....NAIP, June 2015 - August 2015 Imagery... Roads.... Roads within US Forest Service Lands..... GNIS, 1980 - 2017 Hydrography......GNIS, 1980 - 2017 Contours.....National Hydrography Dataset, 2004 - 2018 Contours.....Multiple sources; see metadata file 2016 - 2017 Public Land Survey System......BLM, 2017 Wetlands.....BLM, 2017





ARIZONA

3

5

2 Hanks Draw

4 O W Point

3 Heber

NSN. 7643016353788 NGA REF NO. US GS X 24 K 5609