
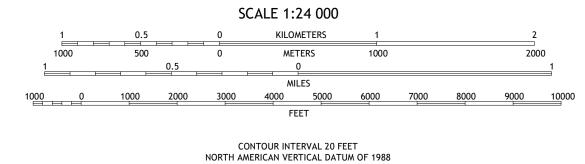


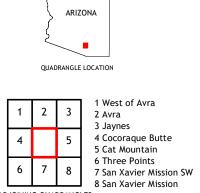
Produced by the United States Geological Survey



Grid Zone Designati 12S



This map was produced to conform with the National Geospatial Program US Topo Product Standard.



ADJOINING QUADRANGLES



ROAD CLASSIFICATION

Secondary Hwy

Local Road