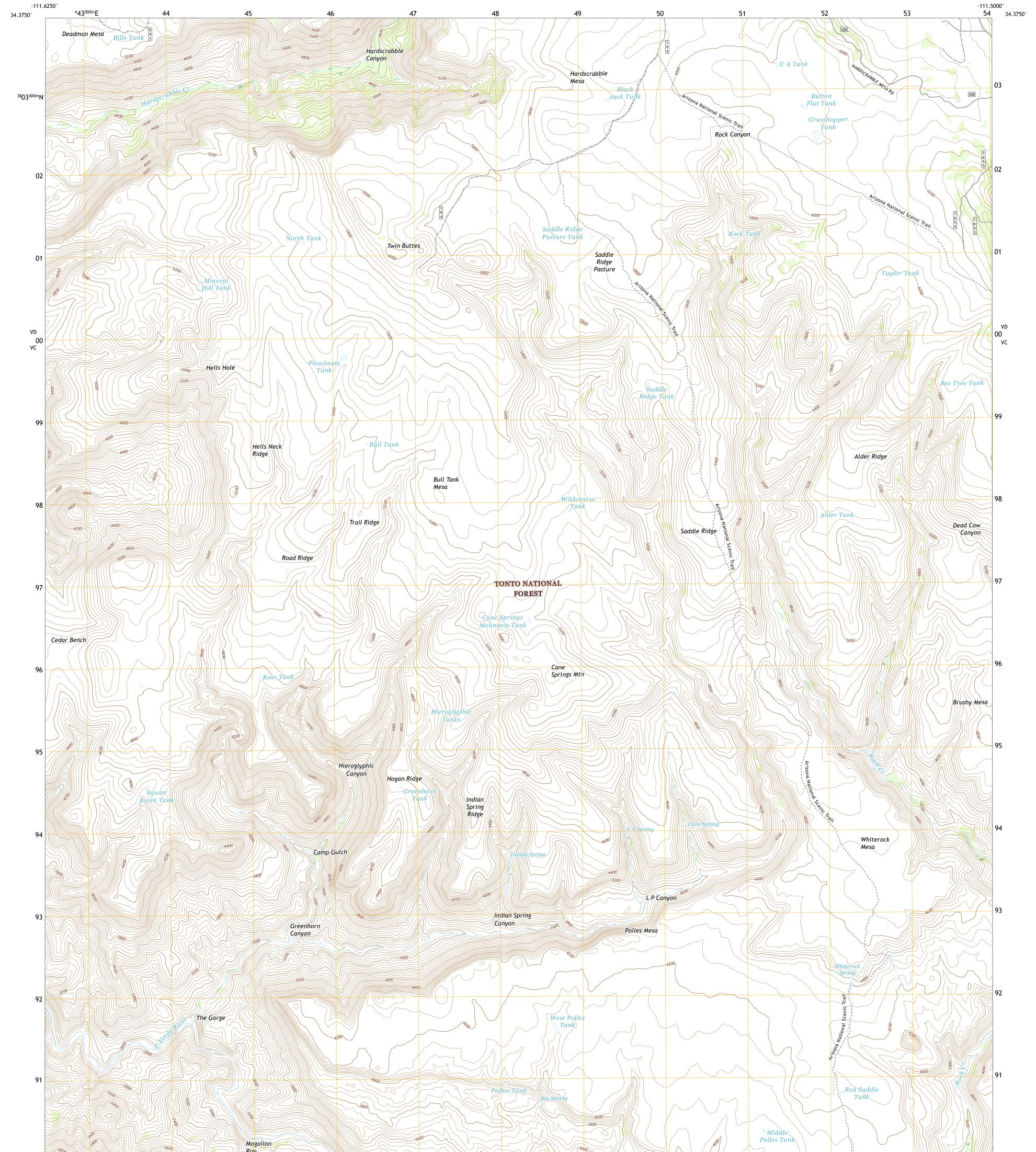


U.S. DEPARTMENT OF THE INTERIOR U.S. GEOLOGICAL SURVEY



USEST SEPARCE USEST SEPARCE

CANE SPRINGS MOUNTAIN QUADRANGLE ARIZONA - GILA COUNTY 7.5-MINUTE SERIES




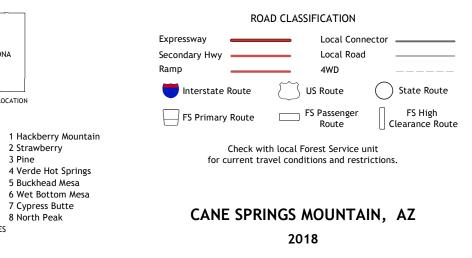


Produced by the United States Geological Survey North American Datum of 1983 (NAD83) World Geodetic System of 1984 (WGS84). Projection and 1 000-meter grid:Universal Transverse Mercator, Zone 12S This map is not a legal document. Boundaries may be generalized for this map scale. Private lands within government reservations may not be shown. Obtain permission before entering private lands.

Imagery.....NAIP, June 2015 - August 2015 Roads.....U.S. Census Bureau, 2014 - 2018 Roads within US Forest Service Lands.......FSTopo Data with limited Forest Service updates, 2014 - 2018GNIS, 1980 - 2011 Names...

0°19′ 6 MILS





ARIZONA

3

8

NSN. 7643016353846 NGA REF NO. US GS X 24 K 7042