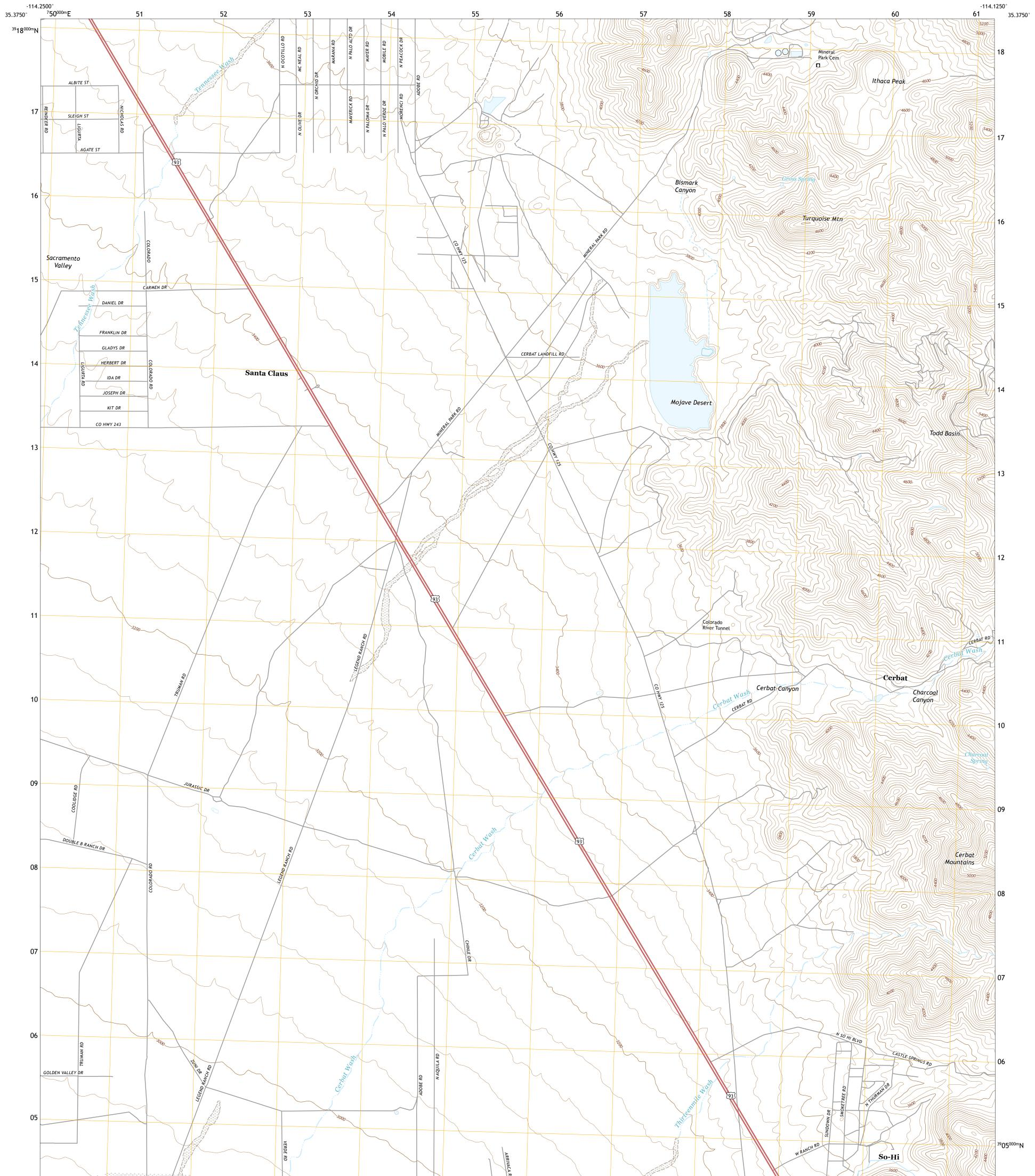
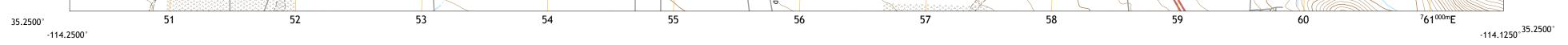


U.S. DEPARTMENT OF THE INTERIOR U.S. GEOLOGICAL SURVEY



CERBAT QUADRANGLE ARIZONA - MOHAVE COUNTY 7.5-MINUTE SERIES





Produced by the United States Geological Survey North American Datum of 1983 (NAD83) World Geodetic System of 1984 (WGS84). Projection and 1 000-meter grid:Universal Transverse Mercator, Zone 11S This map is not a legal document. Boundaries may be generalized for this map scale. Private lands within government reservations may not be shown. Obtain permission before entering private lands.

 Imagery......NAIP, May 2015 - October 2015

 Roads.....U.S.
 Census
 Bureau,
 2018

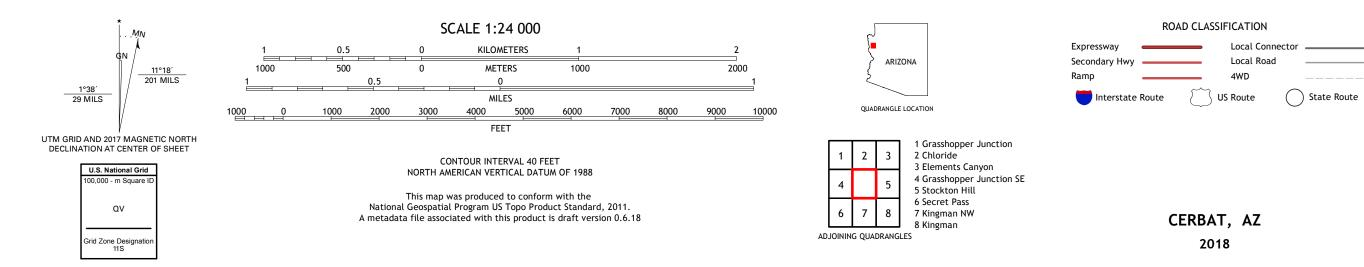
 Names......GNIS, 1980 - 2017

 Hydrography.....National Hydrography Dataset,
 2002
 2011

 Contours.....National Elevation Dataset,
 2002
 2007

 Boundaries.....Multiple sources;
 see metadata file
 2016 - 2017

 Public Land Survey System......FWS National Wetlands Inventory Not Available



NSN. 7643016353882 NGA REF NO. US GS X 24 K 69 601