Produced by the United States Geological Survey

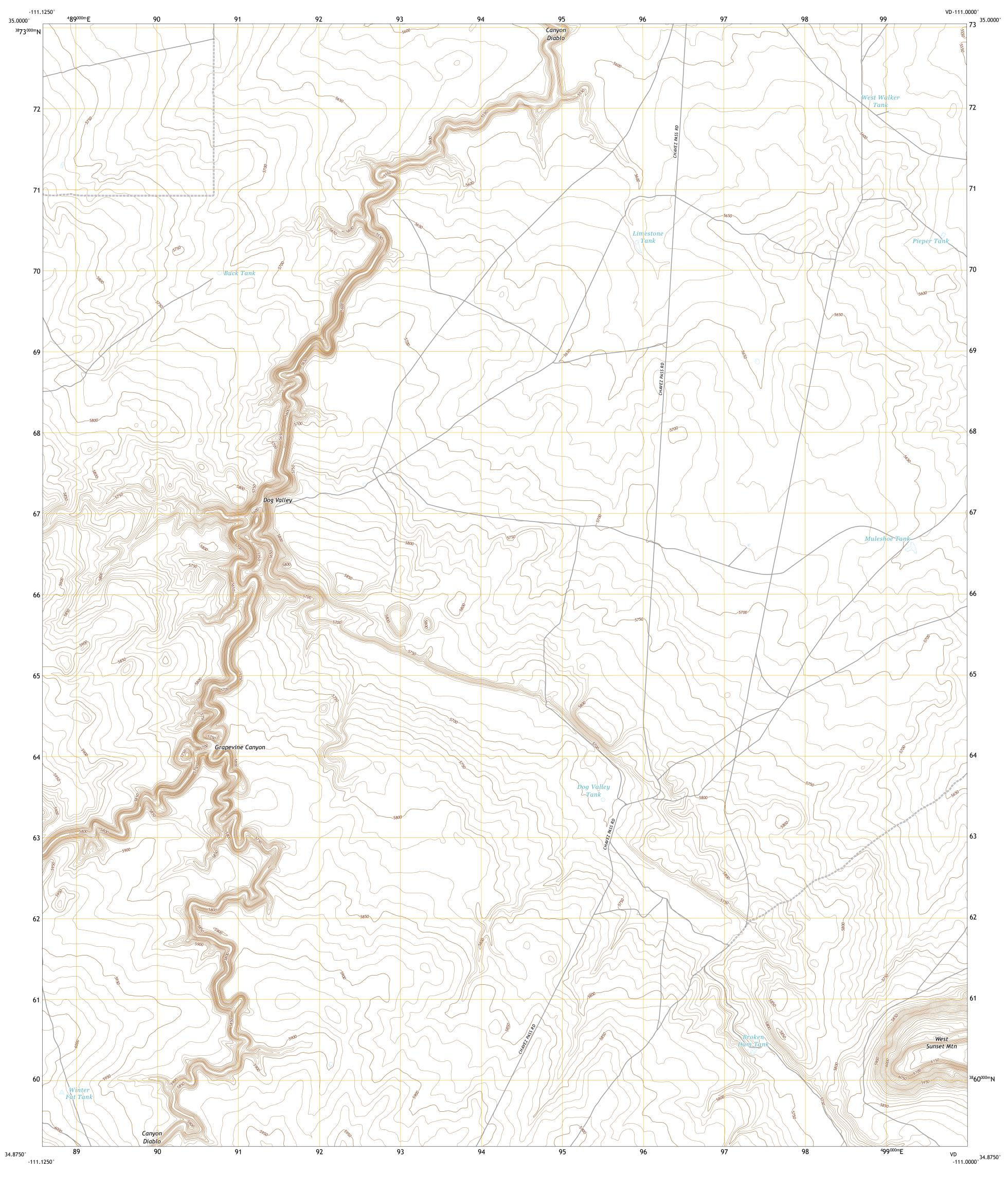
This map is not a legal document. Boundaries may be generalized for this map scale. Private lands within government reservations may not be shown. Obtain permission before

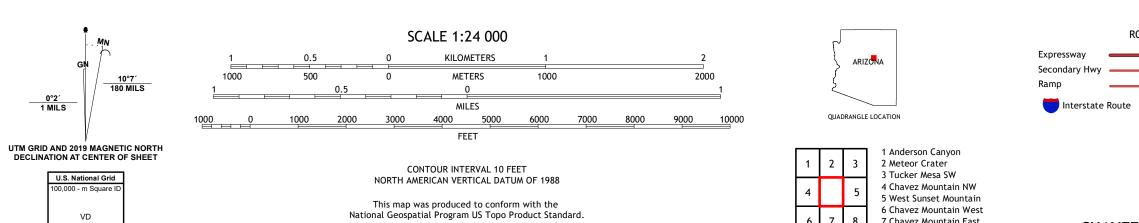
VD


Grid Zone Designation 12S

North American Datum of 1983 (NAD83) World Geodetic System of 1984 (WGS84). Projection and 1 000-meter grid:Universal Transverse Mercator, Zone 12S

entering private lands.







6 Chavez Mountain West

7 Chavez Mountain East

8 Sunset Pass

ADJOINING QUADRANGLES

ROAD CLASSIFICATION

US Route

Local Road

State Route

4WD