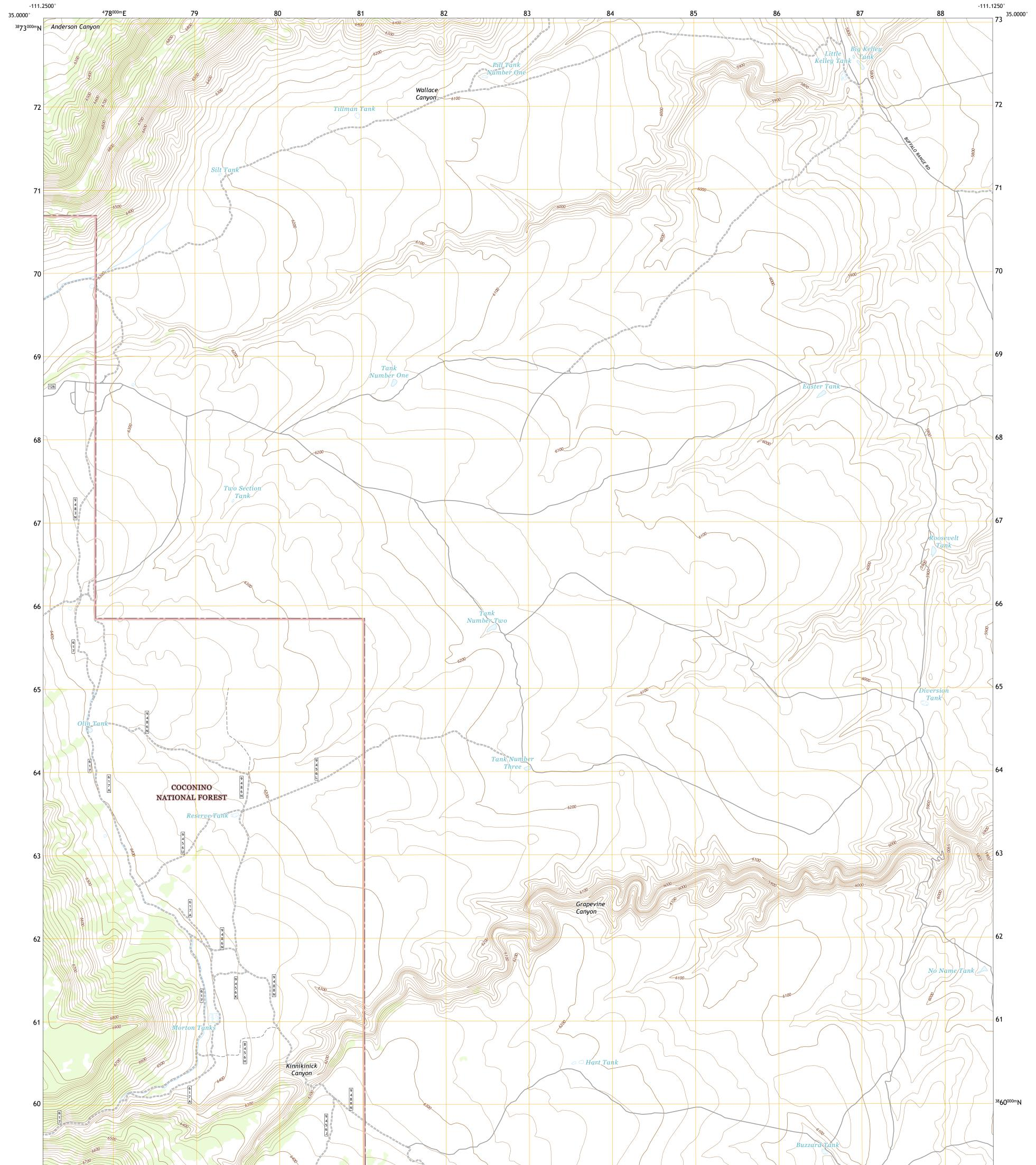


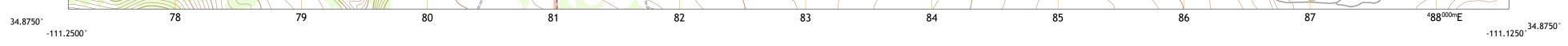
U.S. DEPARTMENT OF THE INTERIOR U.S. GEOLOGICAL SURVEY





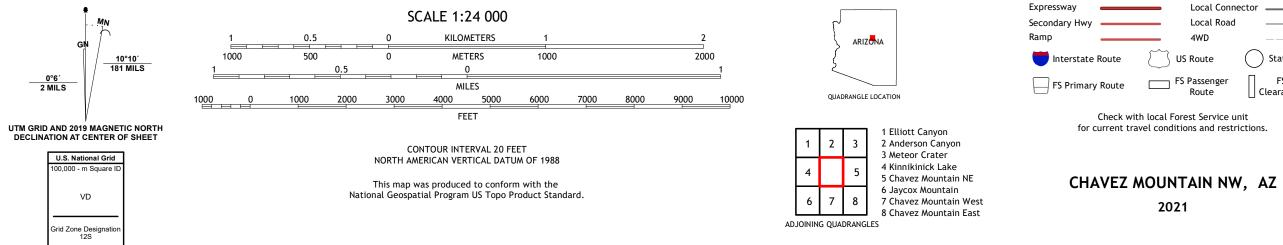
CHAVEZ MOUNTAIN NW QUADRANGLE ARIZONA - COCONINO COUNTY 7.5-MINUTE SERIES






Produced by the United States Geological Survey North American Datum of 1983 (NAD83) World Geodetic System of 1984 (WGS84). Projection and 1 000-meter grid:Universal Transverse Mercator, Zone 125 This map is not a legal document. Boundaries may be generalized for this map scale. Private lands within government reservations may not be shown. Obtain permission before entering private lands.

Imagery.....NAIP, June 2019 - July 2019 Roads.....U.S. Census Bureau, 2016 - 2018 Roads within US Forest Service Lands......FSTopo Data 0°6′ 2 MILS



ROAD CLASSIFICATION





2021