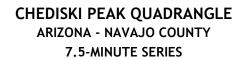
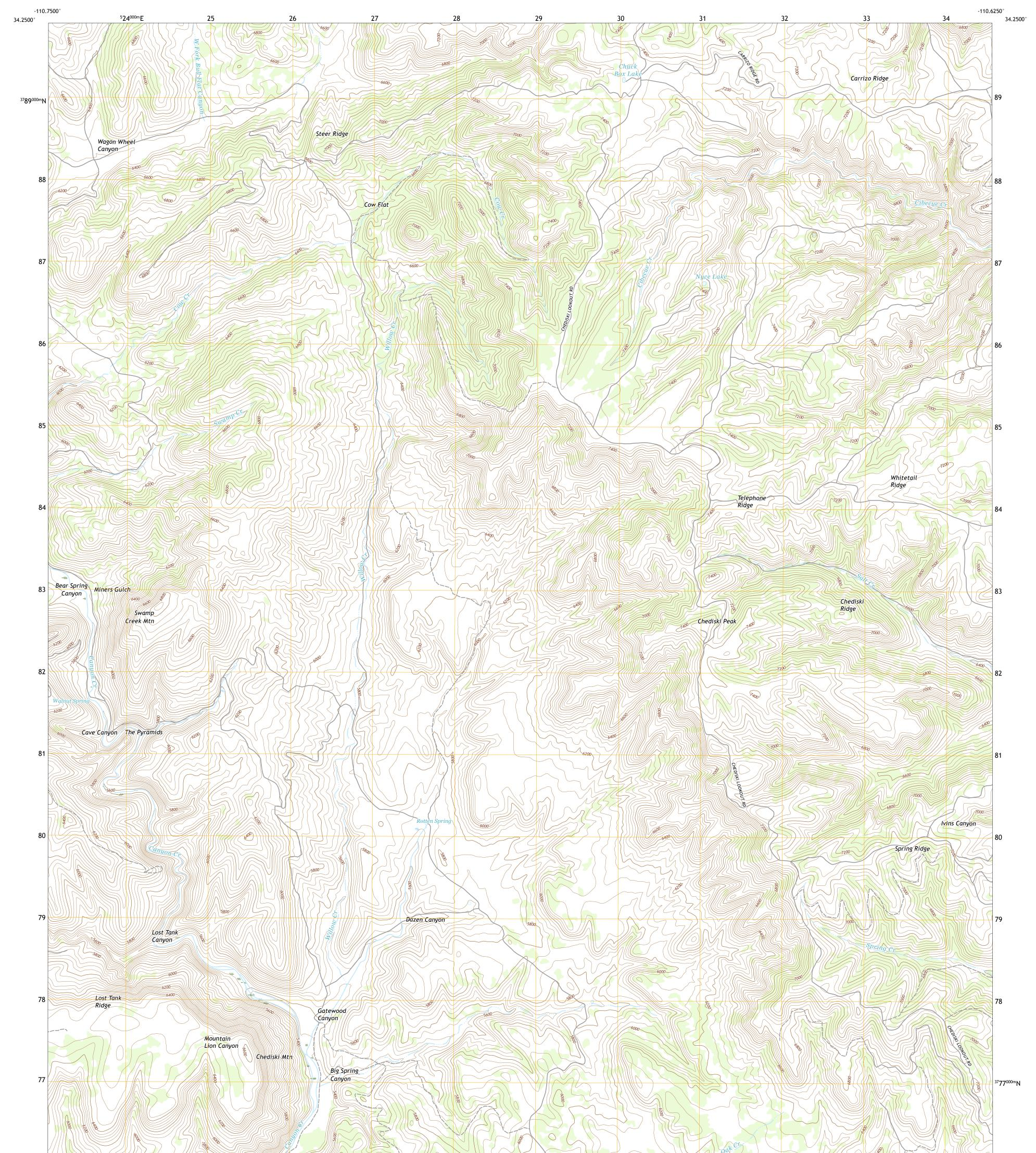


## U.S. DEPARTMENT OF THE INTERIOR U.S. GEOLOGICAL SURVEY



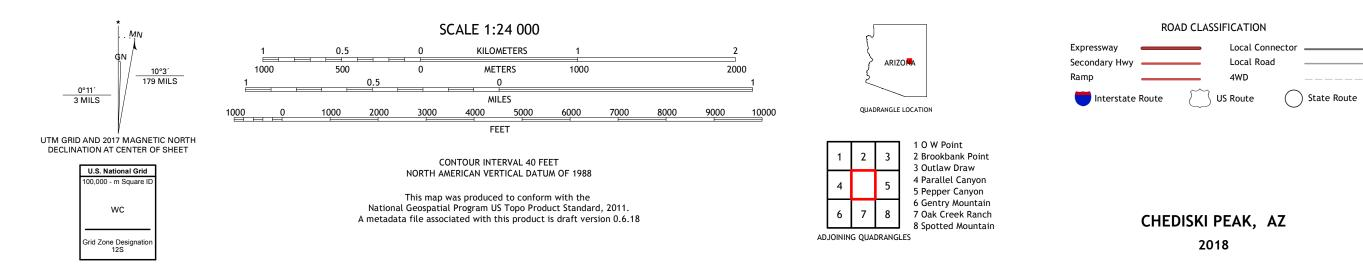






Produced by the United States Geological Survey North American Datum of 1983 (NAD83) World Geodetic System of 1984 (WGS84). Projection and 1 000-meter grid:Universal Transverse Mercator, Zone 12S This map is not a legal document. Boundaries may be generalized for this map scale. Private lands within government reservations may not be shown. Obtain permission before entering private lands.

Imagery......NAIP, June 2015 - August 2015 Roads......ORIS, 1980 - 1984 Names......GNIS, 1980 - 1984 Hydrography......Canter Stream Str



## NSN. 7643016353902 NGA REF NO. US GS X 24 K 69 6 2 3