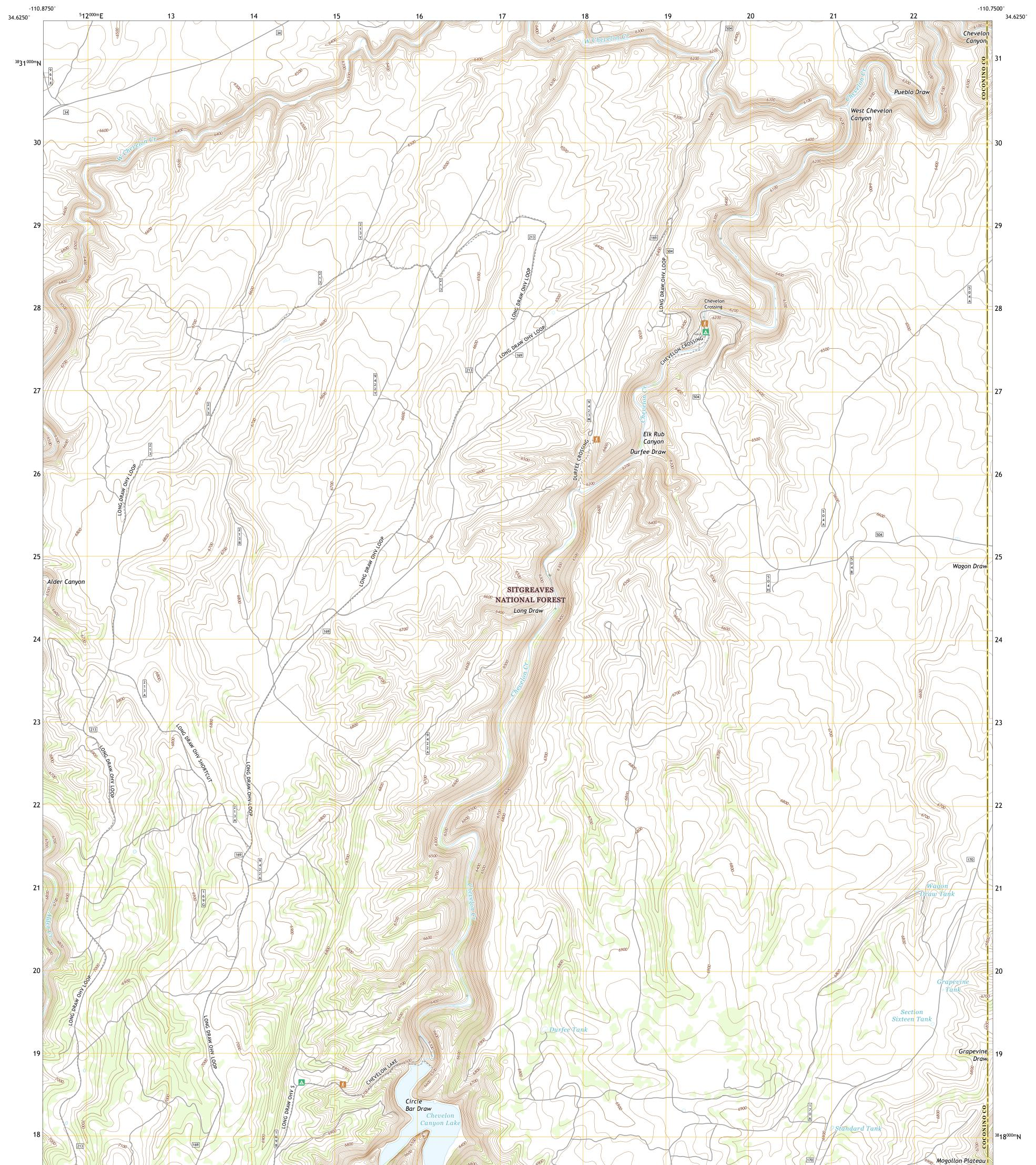


U.S. DEPARTMENT OF THE INTERIOR U.S. GEOLOGICAL SURVEY



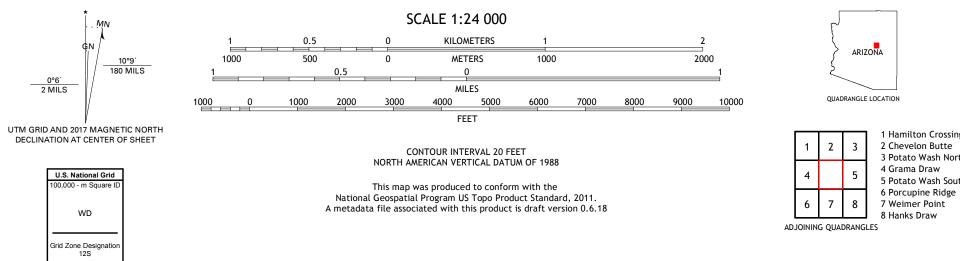
ELEST SERVICE USES MENTONIA CHEVELON CROSSING QUADRANGLE ARIZONA 7.5-MINUTE SERIES

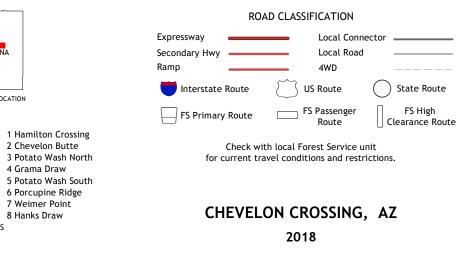




Produced by the United States Geological Survey North American Datum of 1983 (NAD83) World Geodetic System of 1984 (WGS84). Projection and 1 000-meter grid:Universal Transverse Mercator, Zone 12S This map is not a legal document. Boundaries may be generalized for this map scale. Private lands within government reservations may not be shown. Obtain permission before entering private lands.

Imagery......NAIP, June 2015 - August 2015 Roads......U.S. Census Bureau, 2018 Roads within US Forest Service Lands........FSTopo Data with limited Forest Service updates, 2018 Names.......GNIS, 1980 - 1992 Hydrography......Rational Hydrography Dataset, 2005 - 2018 Contours......National Elevation Dataset, 2002 Boundaries......Multiple sources; see metadata file 2016 - 2017 Public Land Survey System........BLM, 2017 Wetlands......FWS National Wetlands Inventory 1983





NSN. 7 6 4 3 0 1 6 3 5 3 9 0 8 NGA REF NO. US GSX24 K 8 4 4 7