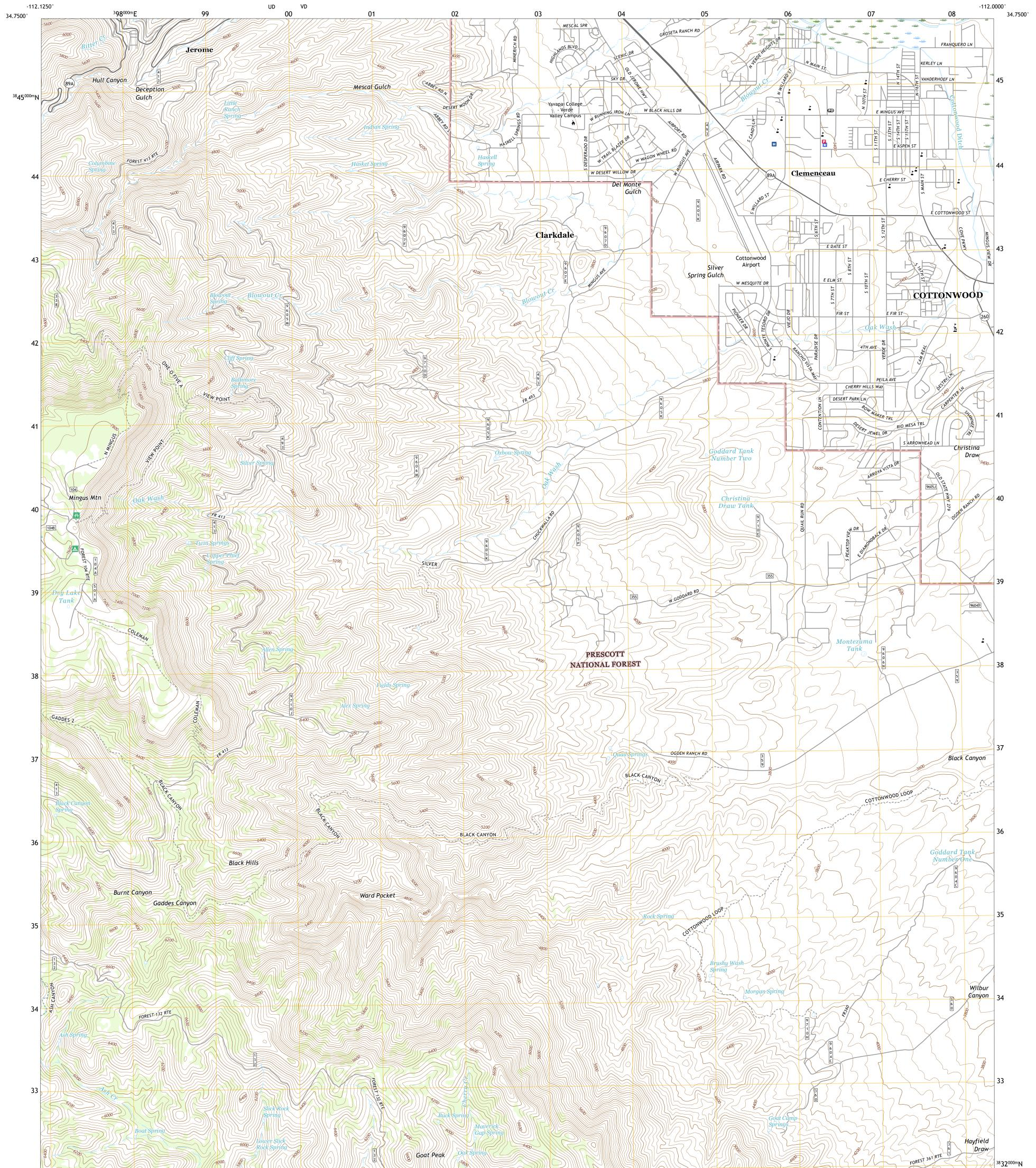


U.S. DEPARTMENT OF THE INTERIOR U.S. GEOLOGICAL SURVEY



USSI STRATE

COTTONWOOD QUADRANGLE ARIZONA - YAVAPAI COUNTY 7.5-MINUTE SERIES




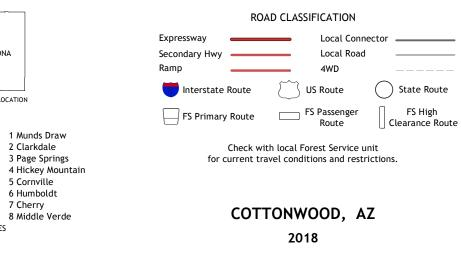


Produced by the United States Geological Survey North American Datum of 1983 (NAD83) World Geodetic System of 1984 (WGS84). Projection and 1 000-meter grid:Universal Transverse Mercator, Zone 12S This map is not a legal document. Boundaries may be generalized for this map scale. Private lands within government reservations may not be shown. Obtain permission before entering private lands.

0°36′ 11 MILS

UD





ARIZONA

3

5

NSN. 7 6 4 3 0 1 6 3 5 3 9 9 2 NGA REF NO. US GS X 2 4 K 1 0 2 8 2