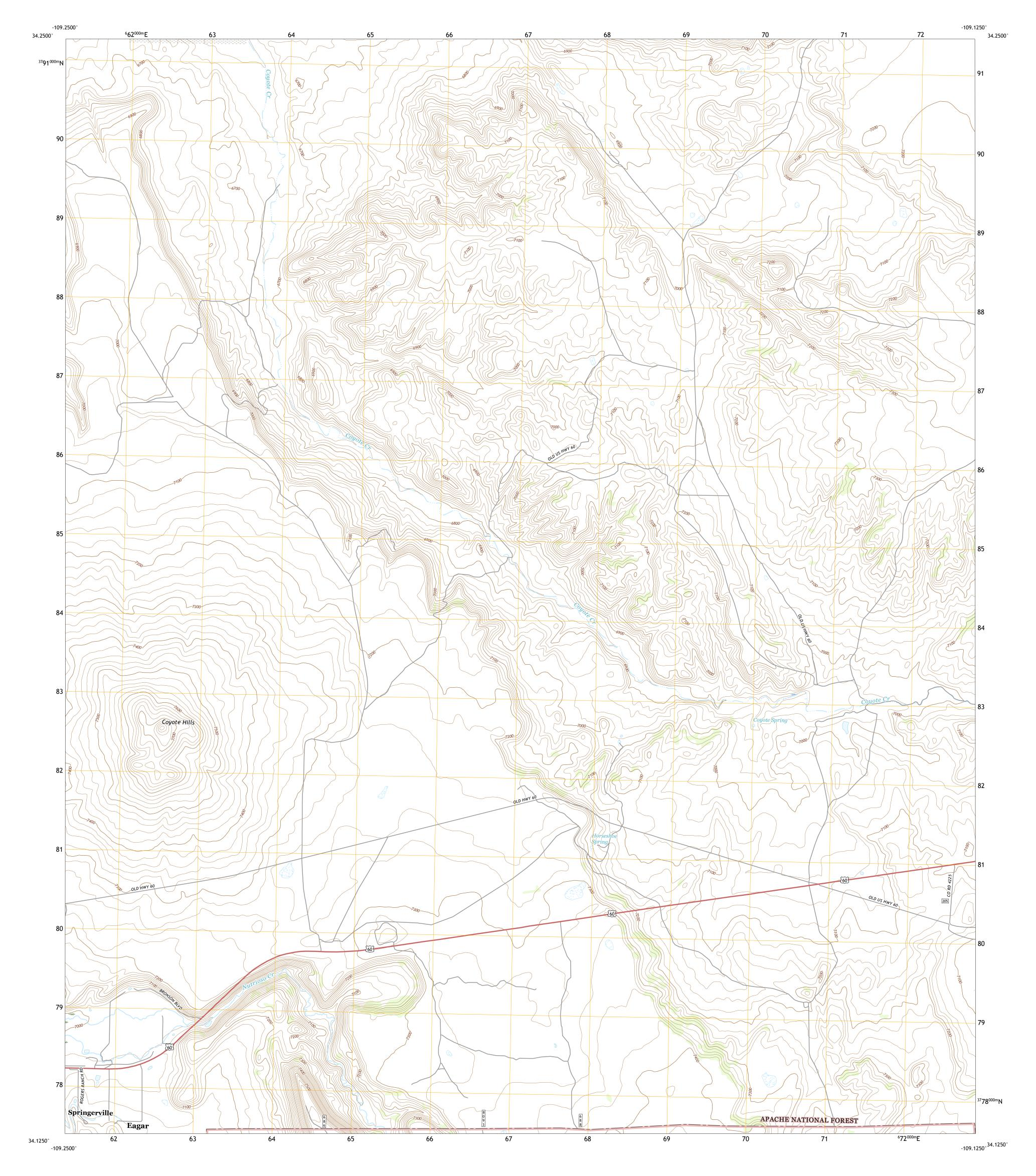


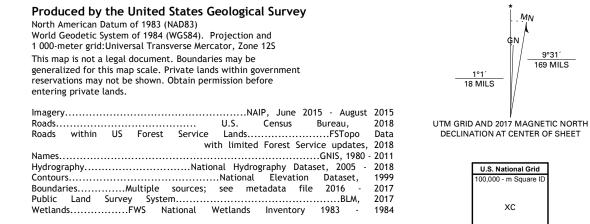
U.S. DEPARTMENT OF THE INTERIOR U.S. GEOLOGICAL SURVEY



UTSIST STRUCT

COYOTE HILLS QUADRANGLE ARIZONA - APACHE COUNTY 7.5-MINUTE SERIES

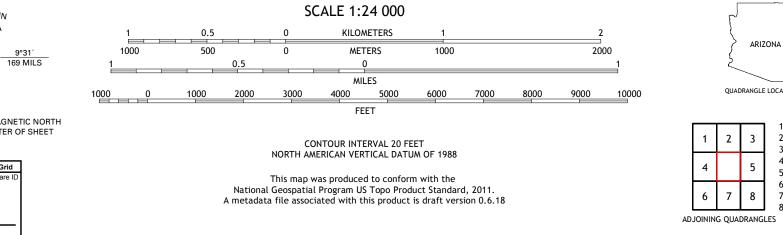


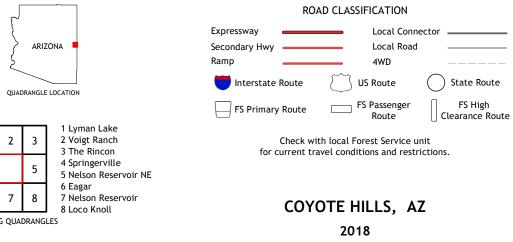


. MN

XC

Grid Zone Designatio 12S





5

8

Ľ

