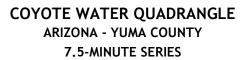
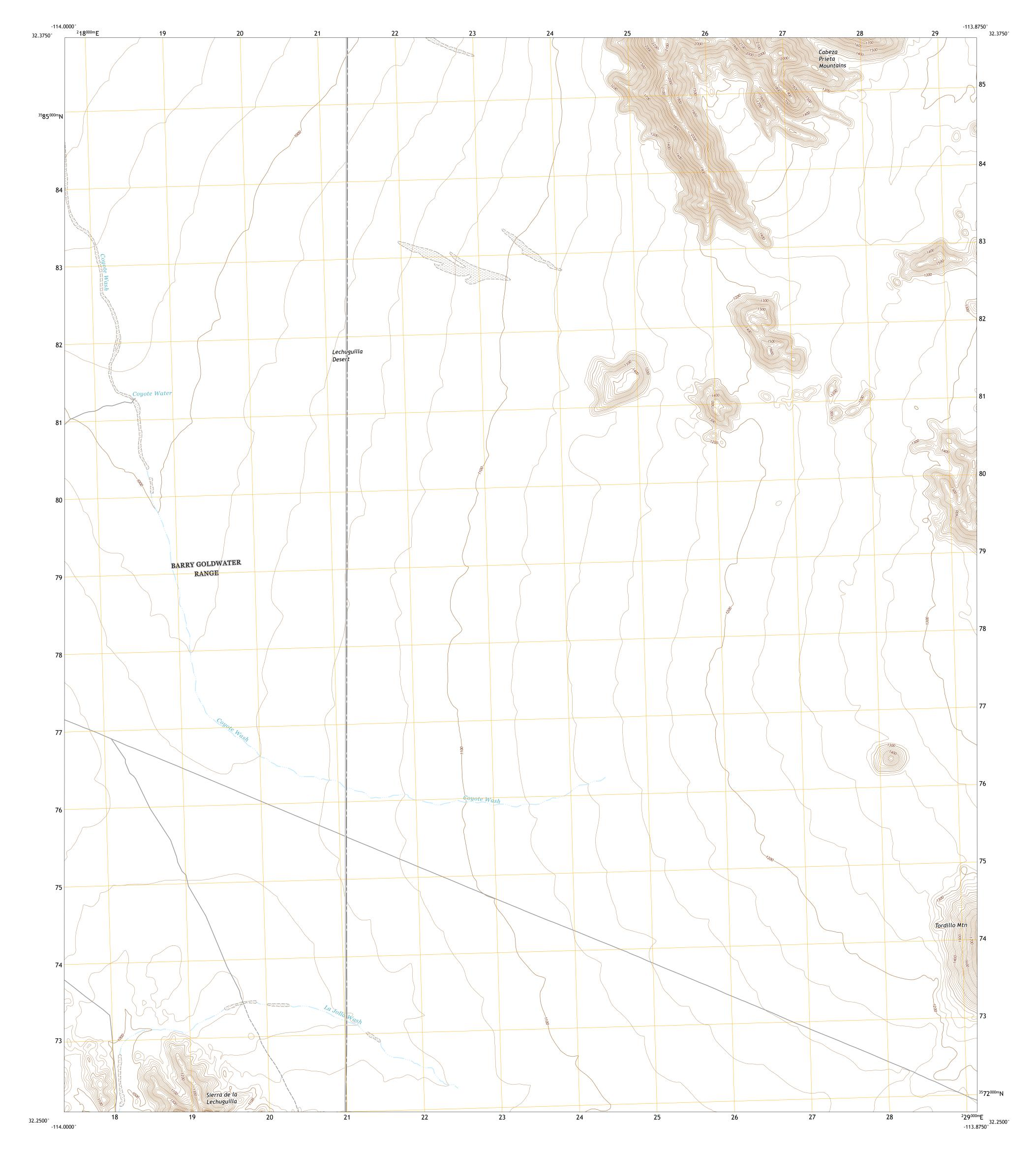


## U.S. DEPARTMENT OF THE INTERIOR U.S. GEOLOGICAL SURVEY







Produced by the United States Geological Survey North American Datum of 1983 (NAD83) World Geodetic System of 1984 (WGS84). Projection and 1 000-meter grid:Universal Transverse Mercator, Zone 11S\12S This map is not a legal document. Boundaries may be generalized for this map scale. Private lands within government reservations may not be shown. Obtain permission before entering private lands.

 Imagery......NAIP, August 2015 - October 2015

 Roads.....U.S.
 Census
 Bureau,
 2018

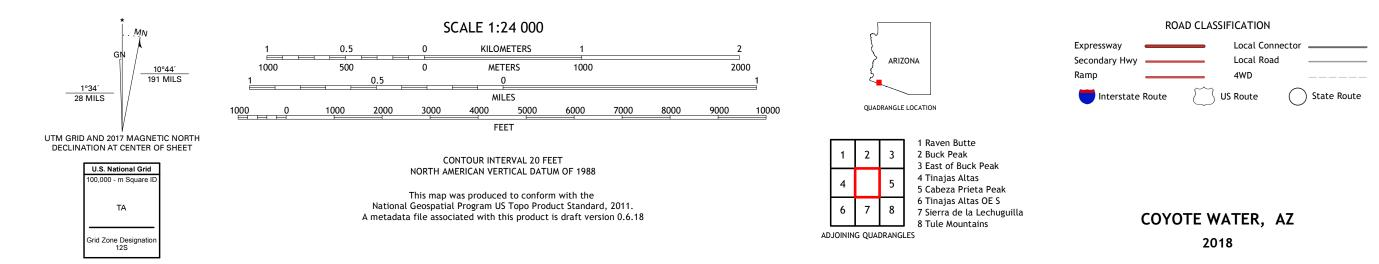
 Names......GNIS, 1980 - 2014

 Hydrography.....National Hydrography Dataset,
 2005 - 2014

 Contours.....National Elevation Dataset,
 2003

 Boundaries.....Multiple sources;
 see metadata
 file
 2015

 Public Land Survey System......FWS National Wetlands
 Inventory Not Available



## NSN. 7 6 4 3 0 1 6 3 5 4 0 0 1 NGA REF NO. US GS X 2 4 K 1 0 5 2 5