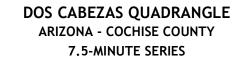
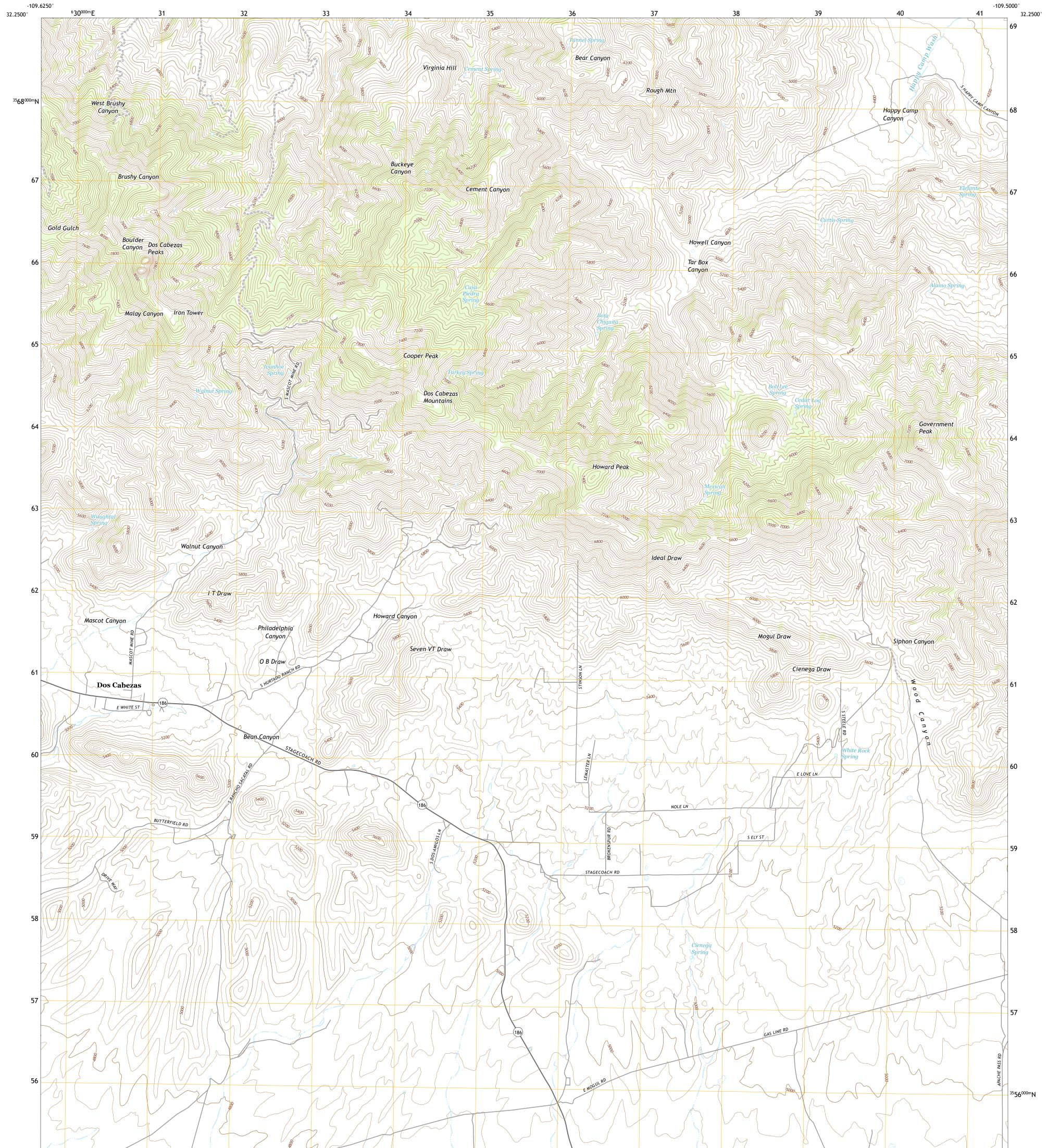


U.S. DEPARTMENT OF THE INTERIOR U.S. GEOLOGICAL SURVEY



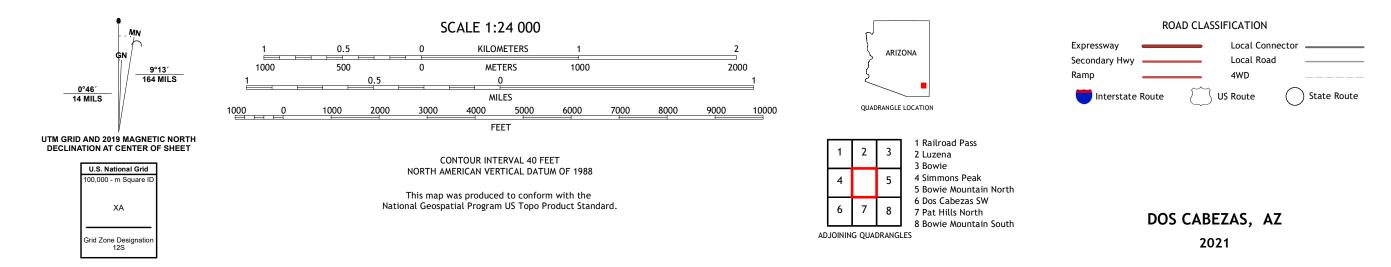






Produced by the United States Geological Survey North American Datum of 1983 (NAD83) World Geodetic System of 1984 (WGS84). Projection and 1 000-meter grid:Universal Transverse Mercator, Zone 12S This map is not a legal document. Boundaries may be generalized for this map scale. Private lands within government reservations may not be shown. Obtain permission before entering private lands.

Imagery......NAIP, June 2019 - June 2019 Roads.......GNIS, 1980 - 2021 Hydrography......GNIS, 1980 - 2021 Hydrography.......National Hydrography Dataset, 2004 - 2019 Contours.....National Elevation Dataset, 2020 Boundaries......Multiple sources; see metadata file 2019 - 2021 Public Land Survey System......BLM, 2017 Wetlands.....BLM, 2017



NGA REF NO. U S G S X 2 4 K 1 2 6 0 0