
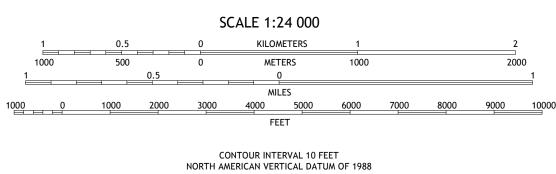


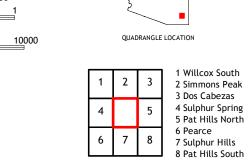
Imagery.... Roads..... Names.....



Grid Zone Designation 12S



This map was produced to conform with the National Geospatial Program US Topo Product Standard, 2011. A metadata file associated with this product is draft version 0.6.18



ADJOINING QUADRANGLES

ARIZONA

