


58

34.6250°

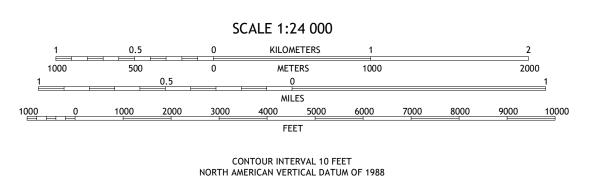
-110.3750°

59

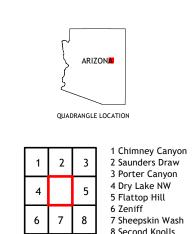


WD

Grid Zone Designation 12S



This map was produced to conform with the National Geospatial Program US Topo Product Standard.



ADJOINING QUADRANGLES

8 Second Knolls



-110.2500° 34.6250°