
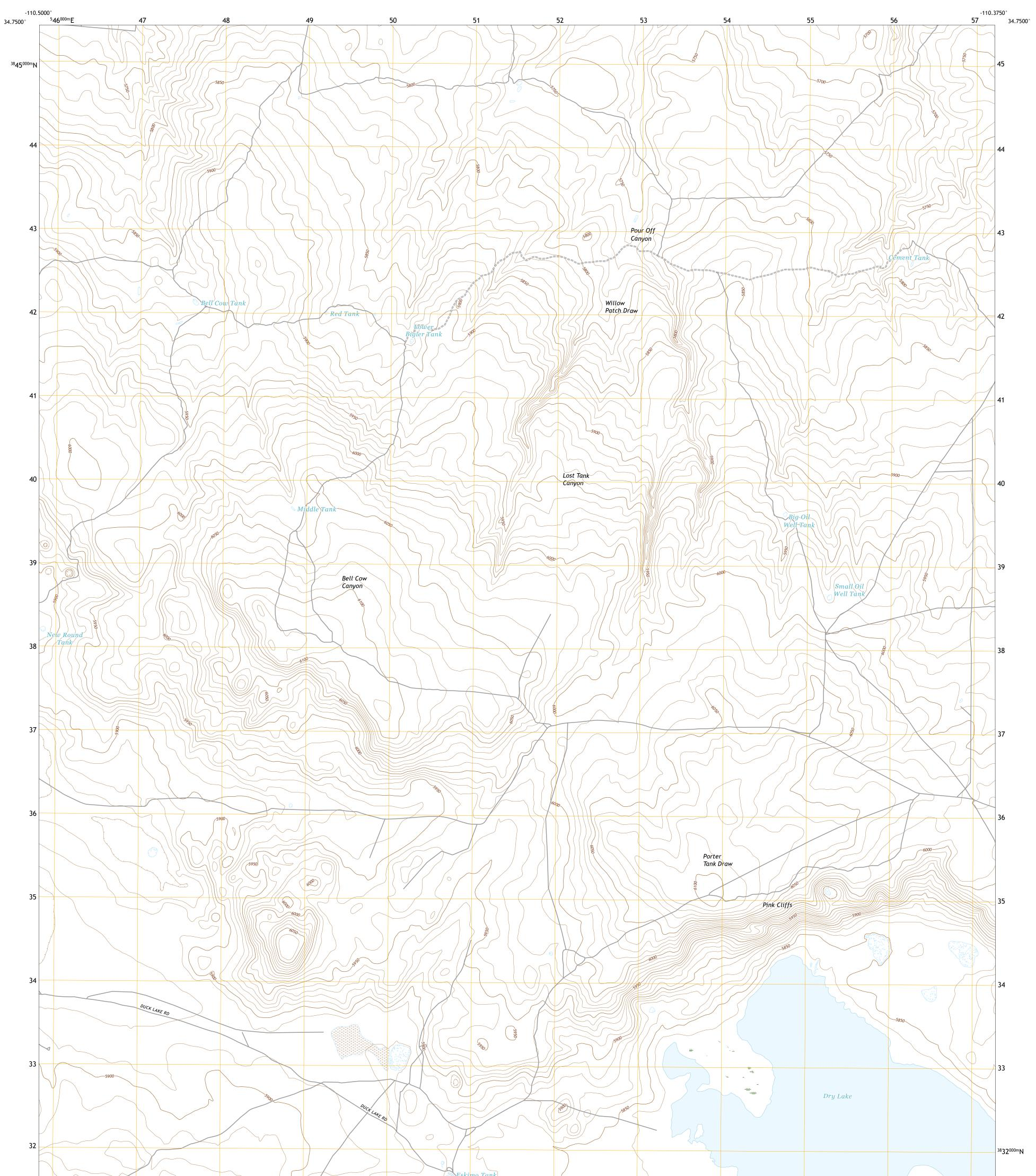


U.S. DEPARTMENT OF THE INTERIOR U.S. GEOLOGICAL SURVEY



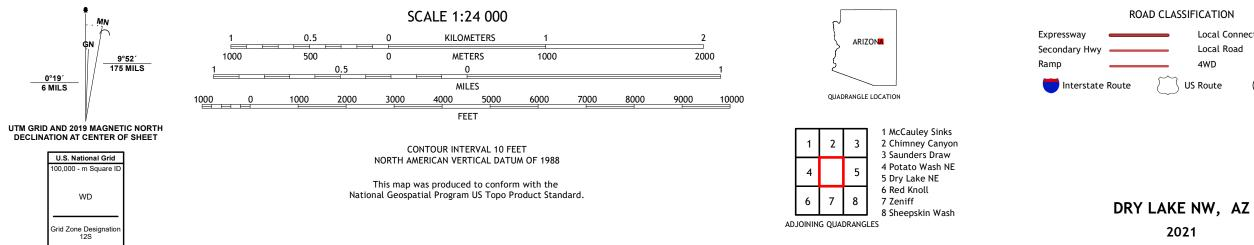


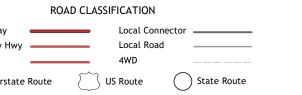




Produced by the United States Geological Survey North American Datum of 1983 (NAD83) World Geodetic System of 1984 (WGS84). Projection and 1 000-meter grid:Universal Transverse Mercator, Zone 125 This map is not a legal document. Boundaries may be generalized for this map scale. Private lands within government reservations may not be shown. Obtain permission before entering private lands.

Imagery......NAIP, June 2019 - July 2019 Roads......ONIS, Densus Bureau, 2018 Names......GNIS, 1980 - 2019 Hydrography......National Hydrography Dataset, 2005 - 2019 Contours.....National Elevation Dataset, 1999 Boundaries.....Multiple sources; see metadata file 2019 - 2021 Public Land Survey System......BLM, 2017 Wetlands.....BLM, 2017





2021

