




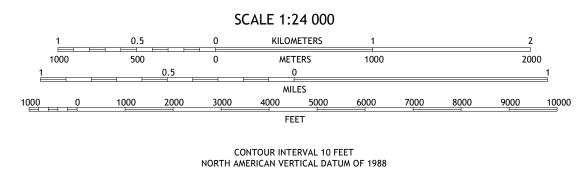
North American Datum of 1983 (NAD83) World Geodetic System of 1984 (WGS84). Projection and 1 000-meter grid:Universal Transverse Mercator, Zone 12R This map is not a legal document. Boundaries may be generalized for this map scale. Private lands within government reservations may not be shown. Obtain permission before entering private lands. Imagery.... Roads..... Names.....NAIP, June 2015 - October 2015 U.S. Census Bureau, 2018GNIS, 2010 - 2018 Hydrography.......National Hydrography Dataset, 2005 - 2014
Contours.......National Elevation Dataset, 2002
Boundaries......Multiple sources; see metadata file 2016 - 2017
Public Land Survey System.......BLM, 2017
Wetlands.....FWS National Wetlands Inventory Not Available

Produced by the United States Geological Survey

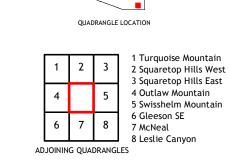


XV

Grid Zone Designation 12R



This map was produced to conform with the National Geospatial Program US Topo Product Standard, 2011. A metadata file associated with this product is draft version 0.6.18



ARIZONA