


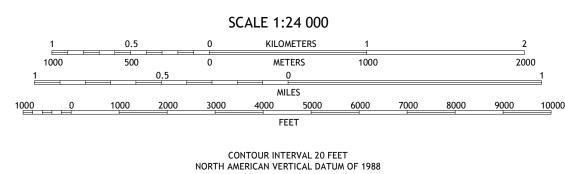
31.6250°

-110.2500°

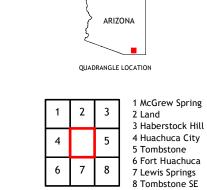


WV

Grid Zone Designation



This map was produced to conform with the National Geospatial Program US Topo Product Standard, 2011. A metadata file associated with this product is draft version 0.6.18



ADJOINING QUADRANGLES



<sup>5</sup>82<sup>000m</sup>E

-110.1250° 31.6250°