


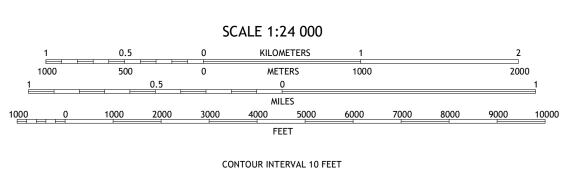
33.3750°

-112.2500°



UB

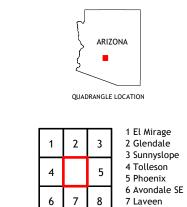
Grid Zone Designati 12S



NORTH AMERICAN VERTICAL DATUM OF 1988

This map was produced to conform with the

National Geospatial Program US Topo Product Standard.



ADJOINING QUADRANGLES

8 Lone Butte



<sup>3</sup>95<sup>000m</sup>E

33.3750° -112.1250°