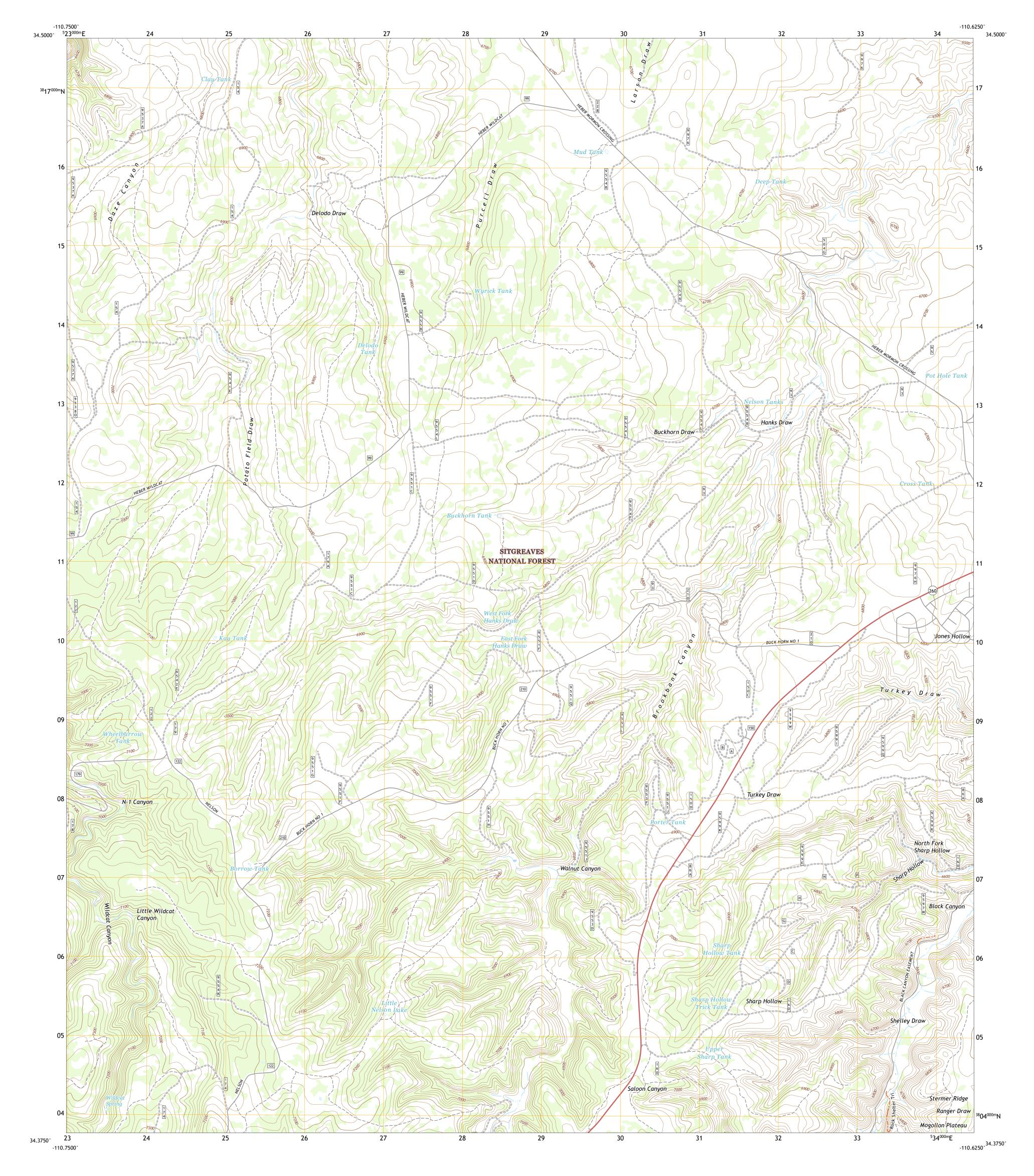


U.S. DEPARTMENT OF THE INTERIOR U.S. GEOLOGICAL SURVEY

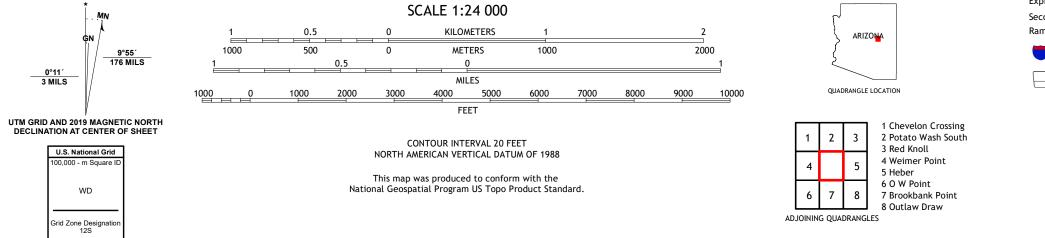


TONIST STATUS

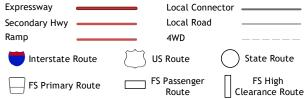
HANKS DRAW QUADRANGLE ARIZONA - NAVAJO COUNTY 7.5-MINUTE SERIES



Produced by the United States Geological Survey North American Datum of 1983 (NAD83) World Geodetic System of 1984 (WGS84). Projection and 1 000-meter grid:Universal Transverse Mercator, Zone 12S This map is not a legal document. Boundaries may be generalized for this map scale. Private lands within government reservations may not be shown. Obtain permission before entering private lands.



ROAD CLASSIFICATION



Check with local Forest Service unit for current travel conditions and restrictions.

HANKS DRAW, AZ

2021