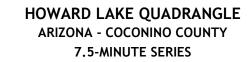
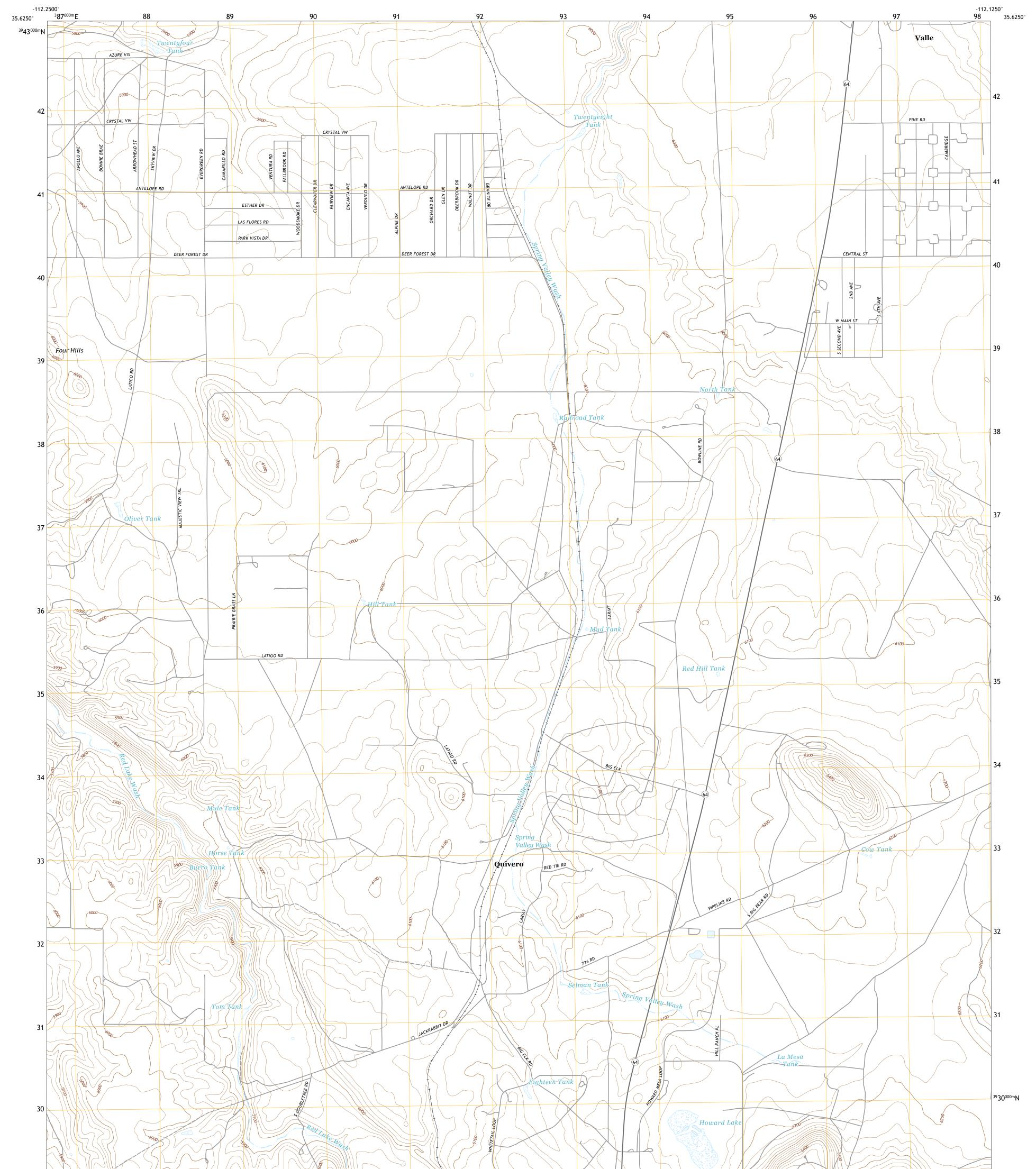


U.S. GEOLOGICAL SURVEY

The National Map US Topo

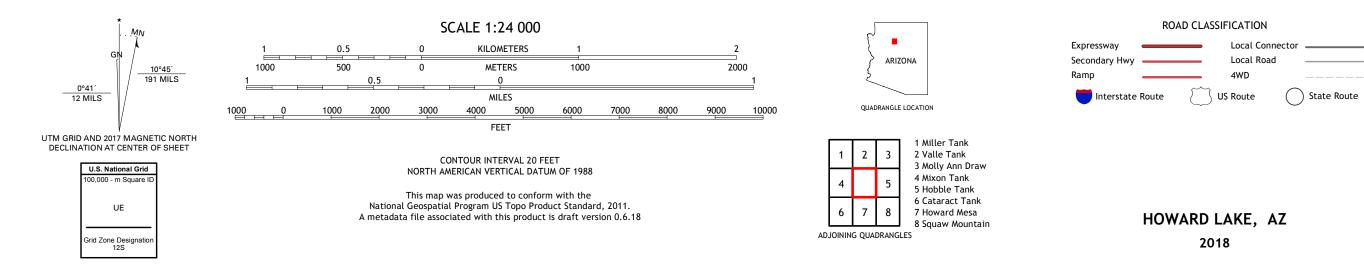






Produced by the United States Geological Survey North American Datum of 1983 (NAD83) World Geodetic System of 1984 (WGS84). Projection and 1 000-meter grid:Universal Transverse Mercator, Zone 12S This map is not a legal document. Boundaries may be generalized for this map scale. Private lands within government reservations may not be shown. Obtain permission before entering private lands.

Imagery.... Roads..... Names..... ...NAIP, June 2015 - August 2015 U.S. Census Bureau, 2018GNIS, 1980



NSN. 764301635481361 NGA REF NO. US GS X 24 K 21 26 2