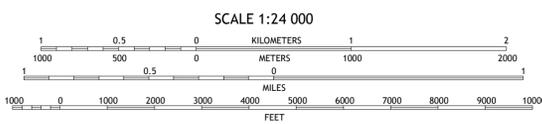



Produced by the United States Geological Survey
North American Datum of 1983 (NAD83)
World Geodetic System of 1984 (WGS84). Projection and 1 000-meter grid: Universal Transverse Mercator, Zone 12S
This map is not a legal document. Boundaries may be generalized for this map scale. Private lands within government reservations may not be shown. Obtain permission before entering private lands.

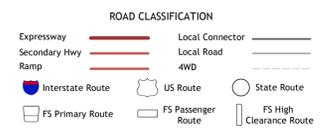


QUADRANGLE LOCATION

1	2	3
4	5	6
7	8	9

ADJOINING QUADRANGLES

- 1 Simmons
- 2 Sullivan Buttes
- 3 Chino Valley North
- 4 Mount Josh
- 5 Chino Valley South
- 6 Skull Valley
- 7 Iron Springs
- 8 Prescott



Check with local Forest Service unit for current travel conditions and restrictions.

JEROME CANYON, AZ
2018



NSA REF. NO. USGS X 2.4 K 2.5 4