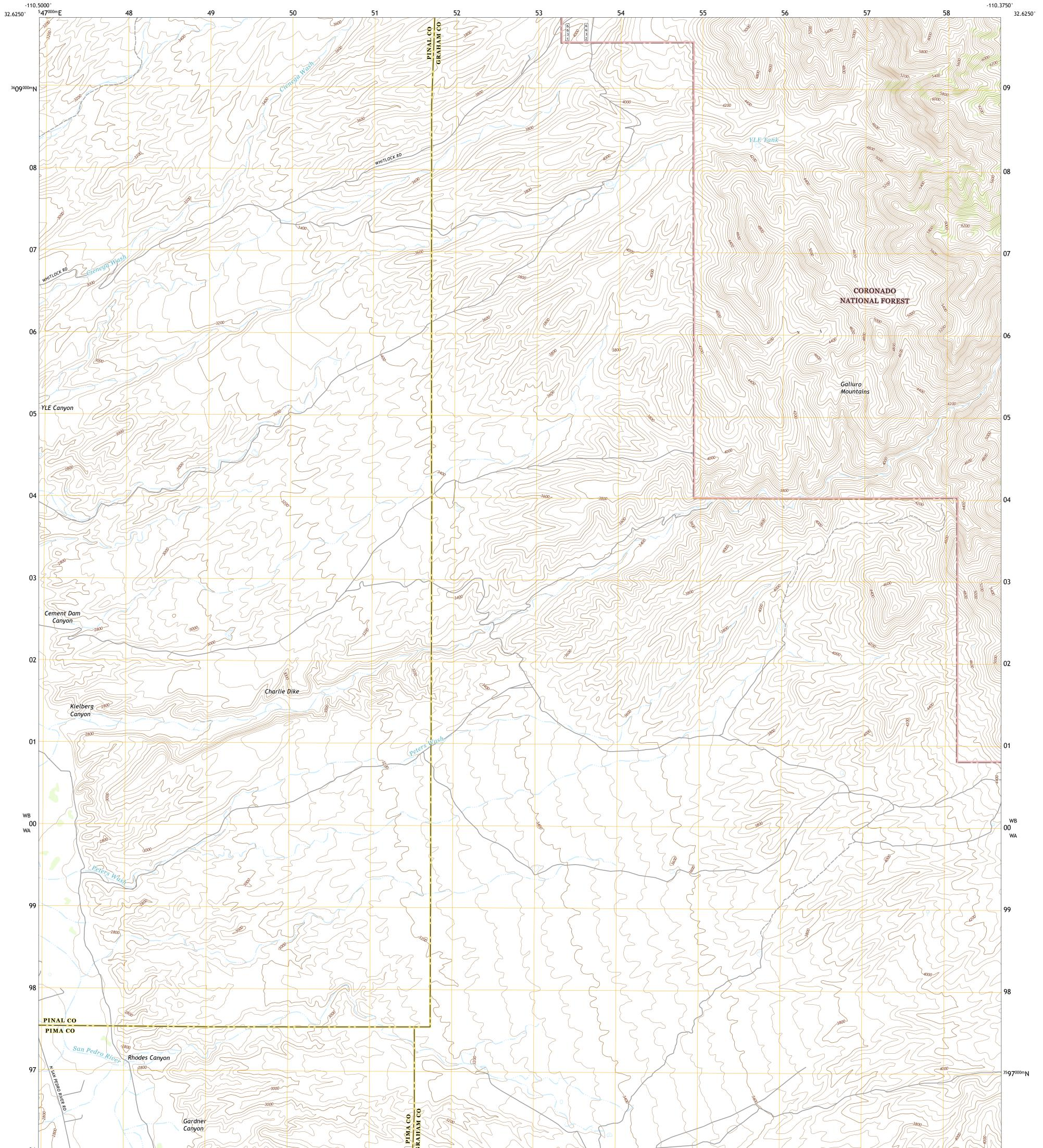


U.S. DEPARTMENT OF THE INTERIOR U.S. GEOLOGICAL SURVEY



UTS STRIKE


KIELBERG CANYON QUADRANGLE ARIZONA 7.5-MINUTE SERIES

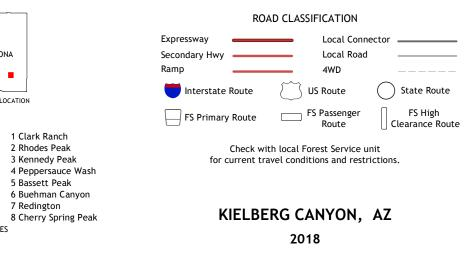




Produced by the United States Geological Survey North American Datum of 1983 (NAD83) World Geodetic System of 1984 (WGS84). Projection and 1 000-meter grid:Universal Transverse Mercator, Zone 12S This map is not a legal document. Boundaries may be generalized for this map scale. Private lands within government reservations may not be shown. Obtain permission before entering private lands.

Imagery		NAIP, May	2015 - Augus	t 2015
Roads	U.S.	Census	Bureau,	2018
Roads within US Forest Se	vice Lands.		FSTopo	Data
	with limite	d Forest Serv	vice updates	, 2018
Names			GNIS,	1980
Hydrography	National H	lydrography D	ataset, 2004	- 2017
Contours	Nat	ional Elevat	ion Dataset,	2002
BoundariesMultiple	sources; s	ee metada	ata file	2015
Public Land Survey System			BLM,	2017
WetlandsFWS Nati	onal Wetlan	ds Inventor	v Not Ava	ailable





7 Redington

NSN. 7643016354470561