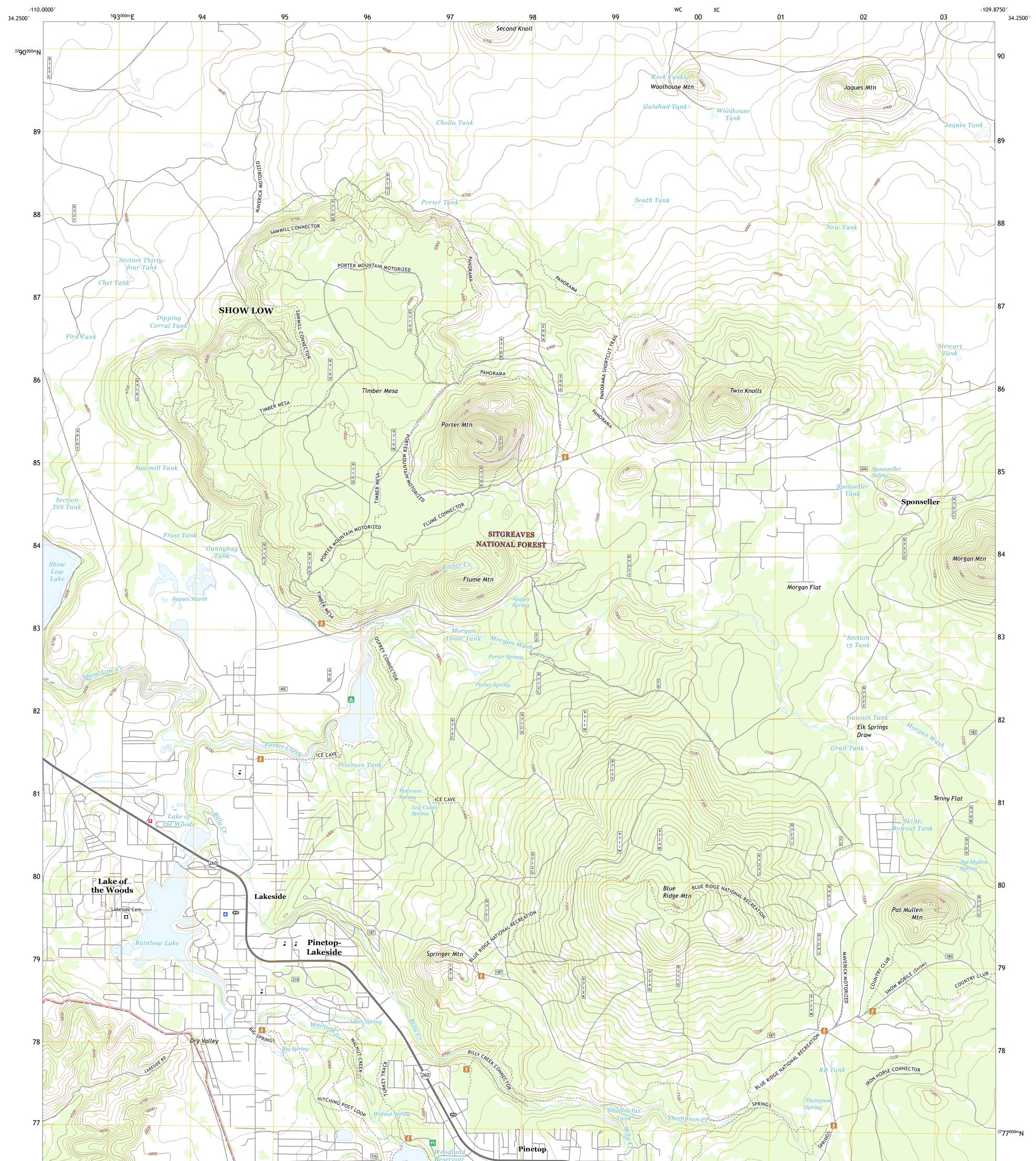



LAKESIDE QUADRANGLE ARIZONA - NAVAJO COUNTY 7.5-MINUTE SERIES

USSEST SEPARCE USSEST

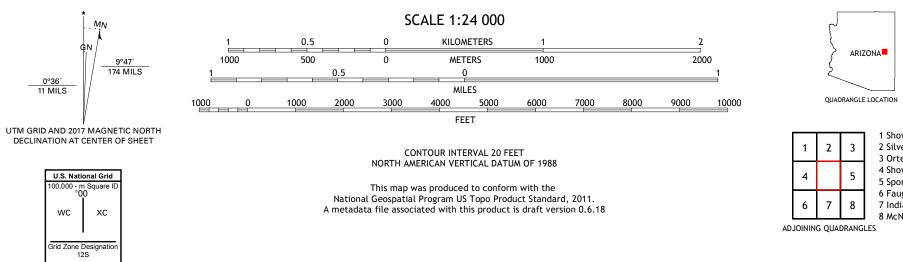


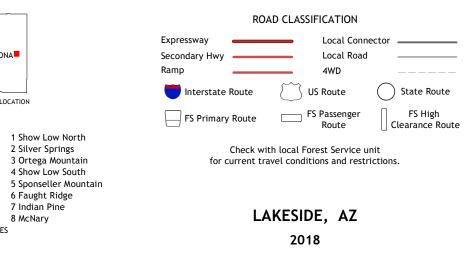


Produced by the United States Geological Survey North American Datum of 1983 (NAD83) World Geodetic System of 1984 (WGS84). Projection and 1 000-meter grid:Universal Transverse Mercator, Zone 12S This map is not a legal document. Boundaries may be generalized for this map scale. Private lands within government reservations may not be shown. Obtain permission before entering private lands.

.....NAIP, June 2015 - August 2015 Imagery... Roads..... Roads within US Forest Service Lands..... Names...

____0°36′____ 11 MILS





8 McNary

