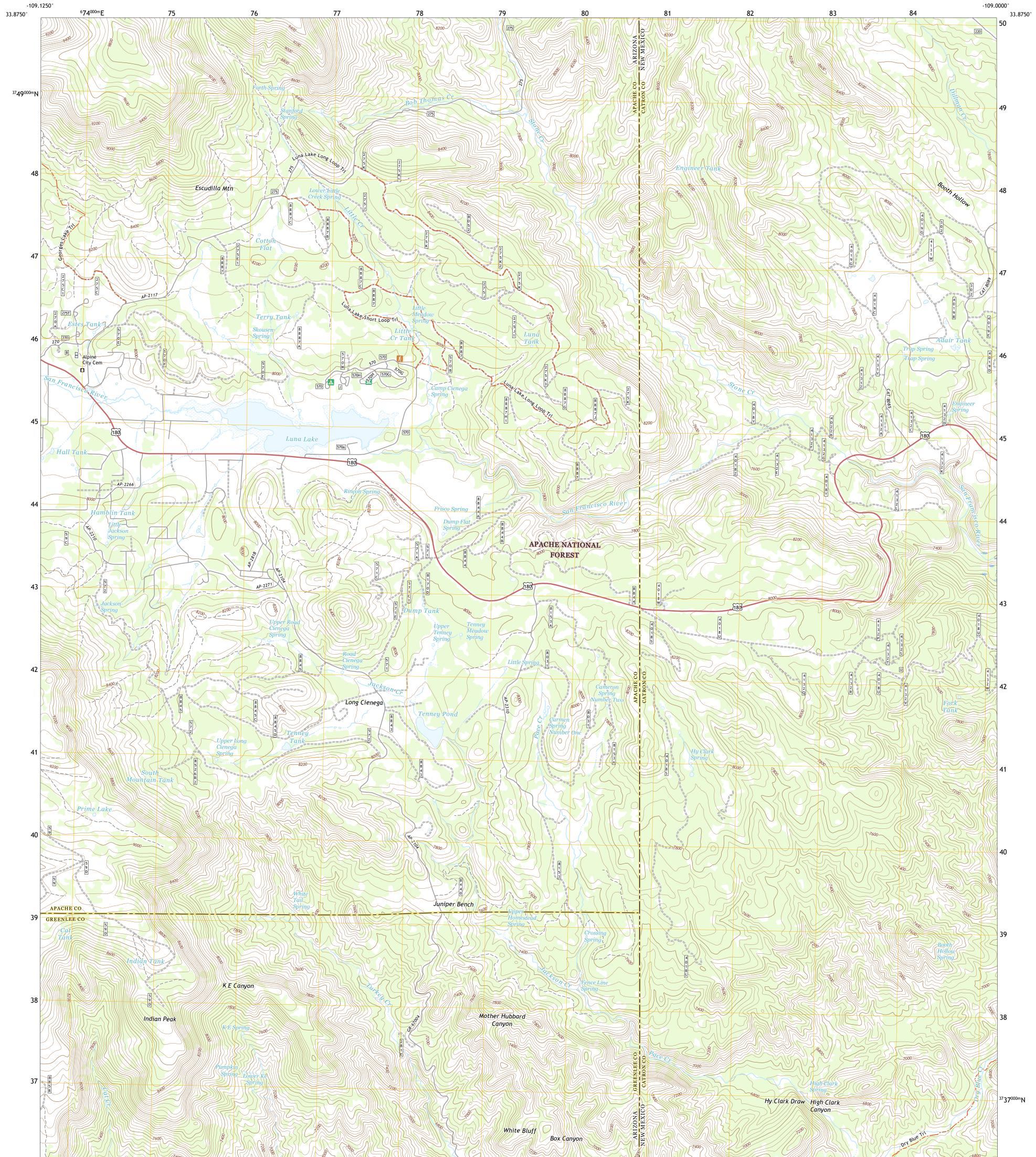


U.S. DEPARTMENT OF THE INTERIOR U.S. GEOLOGICAL SURVEY



ULS STRAKE

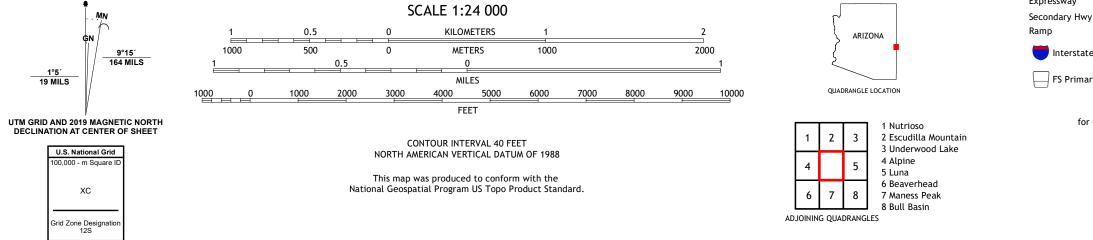
LUNA LAKE QUADRANGLE ARIZONA - NEW MEXICO 7.5-MINUTE SERIES



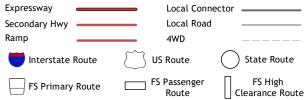


Produced by the United States Geological Survey North American Datum of 1983 (NAD83) World Geodetic System of 1984 (WGS84). Projection and 1 000-meter grid:Universal Transverse Mercator, Zone 12S This map is not a legal document. Boundaries may be generalized for this map scale. Private lands within government reservations may not be shown. Obtain permission before entering private lands.

Imagery......NAIP, September 2019 - June 2020 Roads......U.S. Census Bureau, 2016 Roads within US Forest Service Lands.......FSTopo Data with limited Forest Service updates, 2013 Names.......GNIS, 1980 - 2021 Hydrography......Rational Hydrography Dataset, 2005 - 2019 Contours......Multiple sources; see metadata file 2017 - 2021 Public Land Survey System......BLM, 2017 - 2019 Wetlands......FWS National Wetlands Inventory Not Available



ROAD CLASSIFICATION



Check with local Forest Service unit for current travel conditions and restrictions.

LUNA LAKE, AZ, NM

2021

NSN. 7643016354523 NGA REF NO.USGSX24K26955