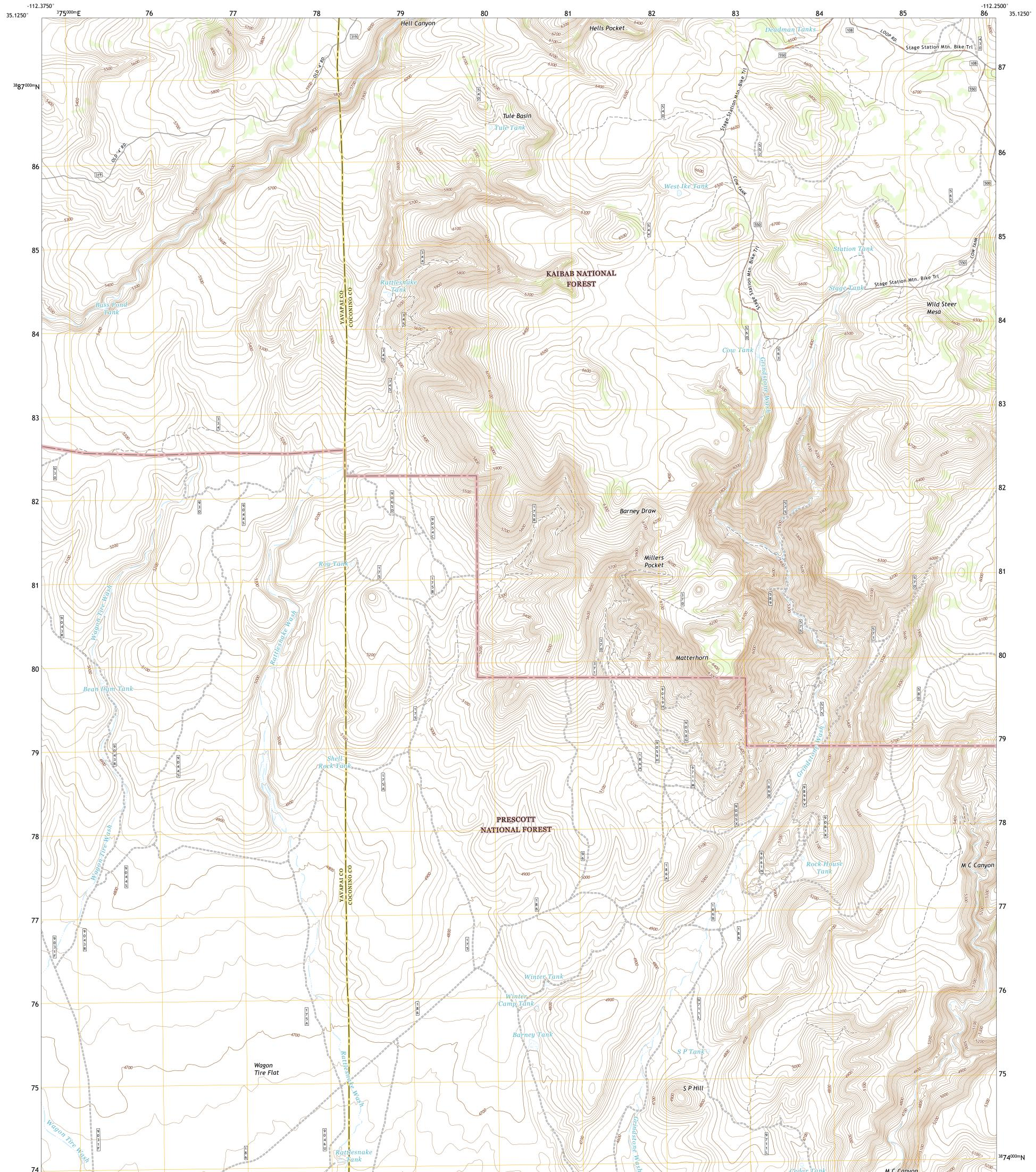


U.S. DEPARTMENT OF THE INTERIOR U.S. GEOLOGICAL SURVEY



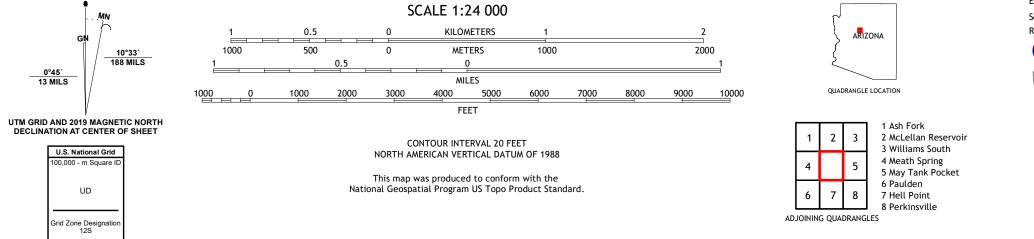
MATTERHORN QUADRANGLE ARIZONA 7.5-MINUTE SERIES



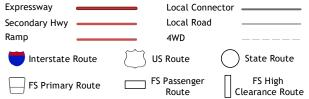


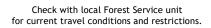
Produced by the United States Geological Survey North American Datum of 1983 (NAD83) World Geodetic System of 1984 (WGS84). Projection and 1 000-meter grid:Universal Transverse Mercator, Zone 12S This map is not a legal document. Boundaries may be generalized for this map scale. Private lands within government reservations may not be shown. Obtain permission before entering private lands.

Imagery......NAIP, June 2019 - June 2019 Roads......U.S. Census Bureau, Not Available Roads within US Forest Service Lands.......FSTopo Data with limited Forest Service updates, 2012 - 2018 Names.......GNIS, 1980 - 2021 Hydrography......National Hydrography Dataset, 2005 - 2019 Contours......Nultiple sources; see metadata file 2017 - 2021 Public Land Survey System......BLM, 2017 Wetlands.....FWS National Wetlands Inventory Not Available











2021