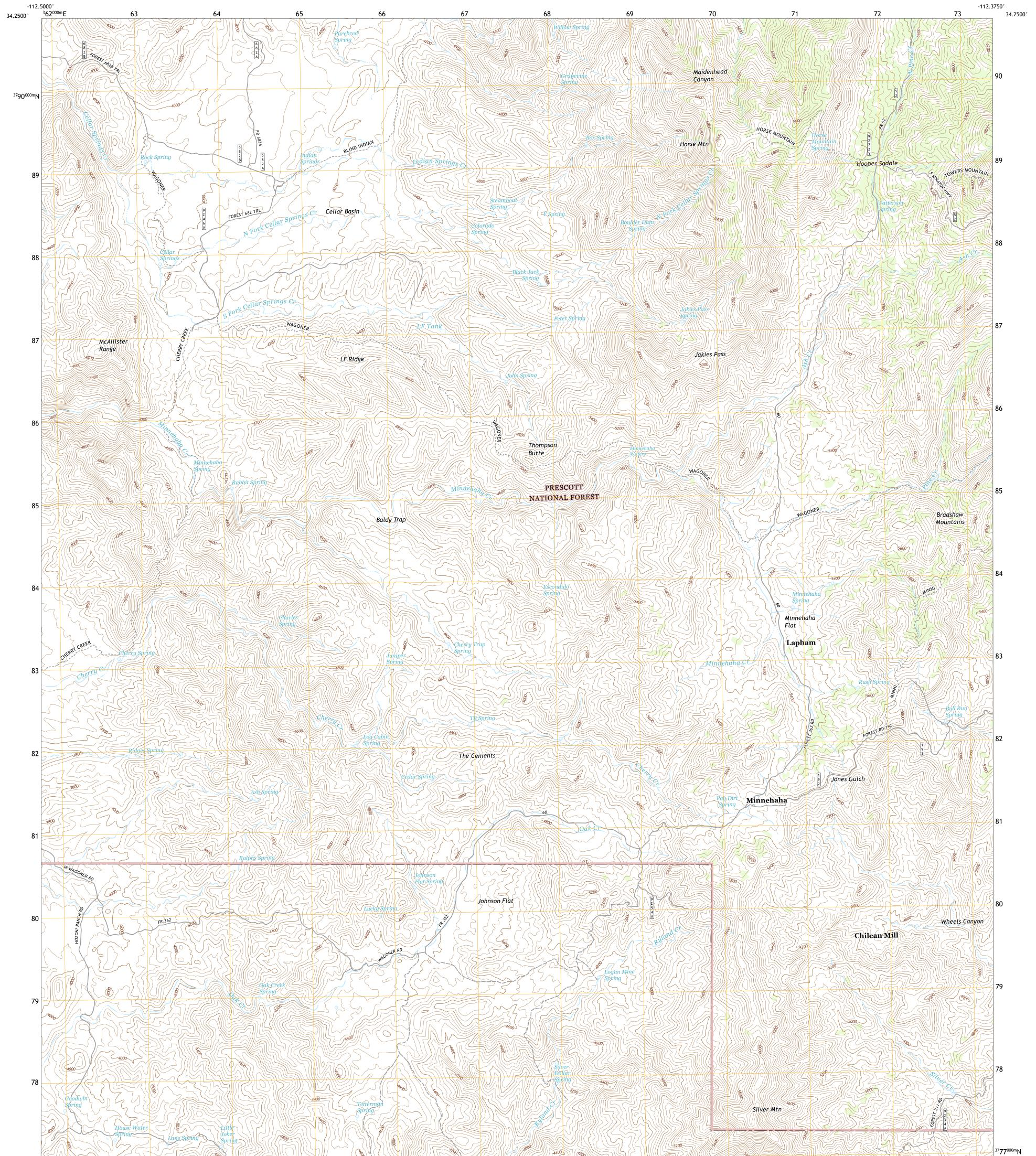


U.S. DEPARTMENT OF THE INTERIOR U.S. GEOLOGICAL SURVEY



USSEST SEPARCE USSEST

MINNEHAHA QUADRANGLE ARIZONA - YAVAPAI COUNTY 7.5-MINUTE SERIES





Produced by the United States Geological Survey North American Datum of 1983 (NAD83) World Geodetic System of 1984 (WGS84). Projection and 1 000-meter grid:Universal Transverse Mercator, Zone 12S This map is not a legal document. Boundaries may be generalized for this map scale. Private lands within government reservations may not be shown. Obtain permission before entering private lands.

 Imagery.
 NAIP, June 2015 - August 2015

 Roads
 U.S. Census Bureau, 2018

 Roads within US Forest Service Lands.
 FSTopo Data

 with limited Forest Service updates, 2014 - 2018


 Names.
 GNIS, 1980 - 2018

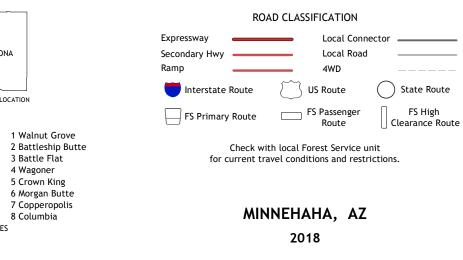
 Hydrography.
 National Hydrography Dataset, 2005 - 2018

 Contours.
 Multiple sources; see metadata file 2016 - 2017

 Public Land Survey System.
 BLM, 2017

 Wetlands.
 FWS National Wetlands Inventory Not Available





3 Battle Flat 4 Wagoner

5 Crown King

