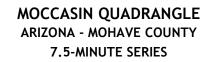
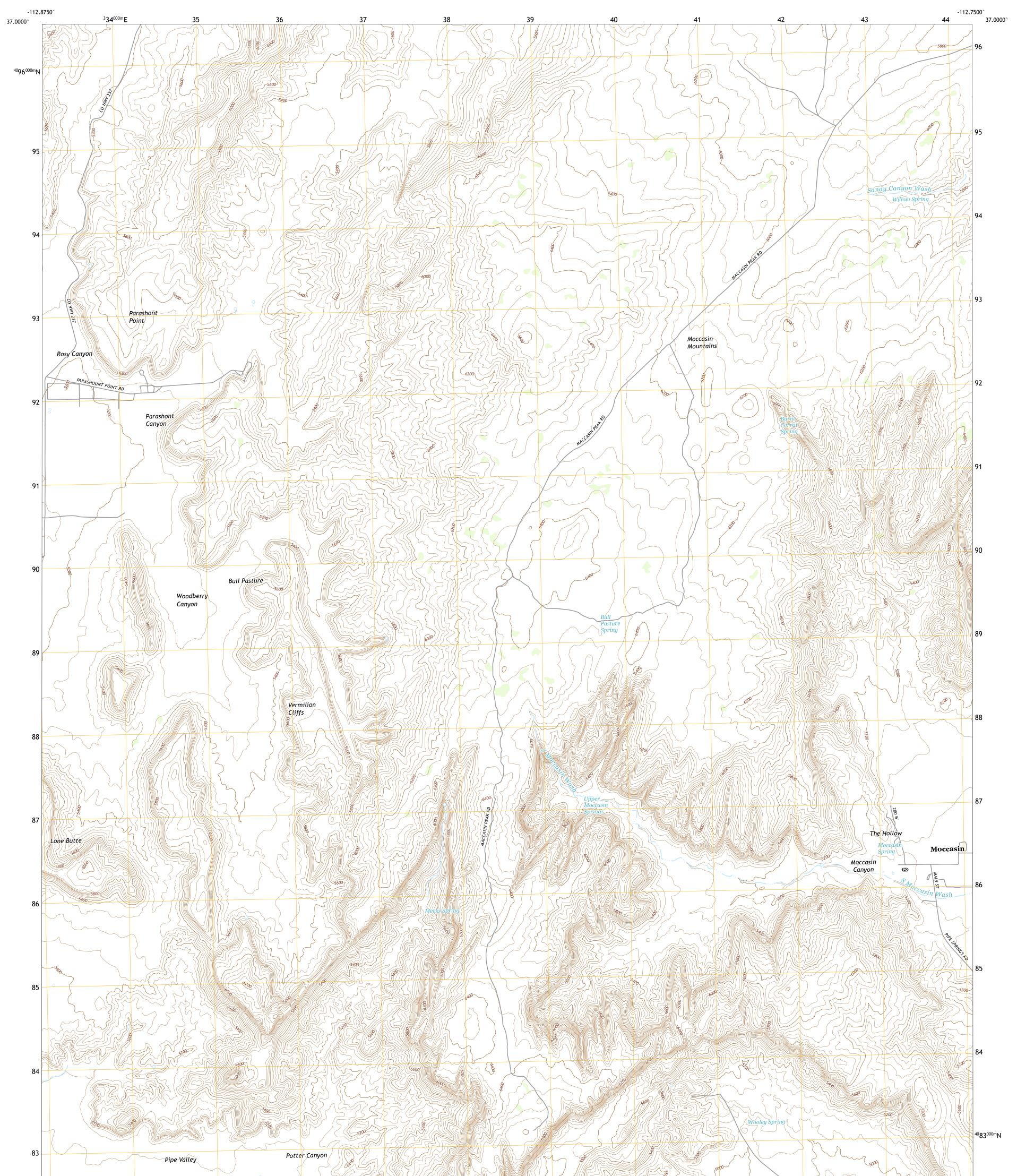


U.S. DEPARTMENT OF THE INTERIOR U.S. GEOLOGICAL SURVEY









Produced by the United States Geological Survey North American Datum of 1983 (NAD83) World Geodetic System of 1984 (WGS84). Projection and 1 000-meter grid:Universal Transverse Mercator, Zone 12S This map is not a legal document. Boundaries may be generalized for this map scale. Private lands within government reservations may not be shown. Obtain permission before entering private lands.

 Imagery......NAIP, June 2015 - October 2015

 Roads......NAIP, June 2015 - October 2015

 Roads......Naional U.S. Census Bureau, 2018

 Names......GNIS, 1980 - 2018

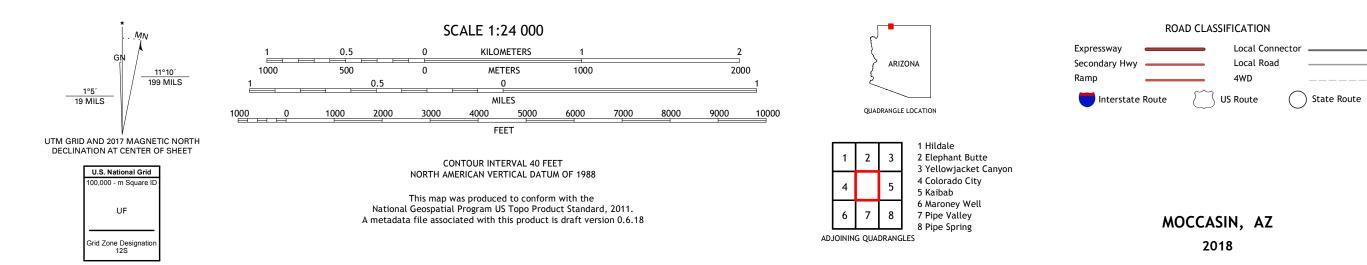
 Hydrography......National Hydrography Dataset, 2002 - 2011

 Contours.....National Elevation Dataset, 2000 - 2018

 Boundaries.....Multiple sources; see metadata file 2015

 Public Land Survey System.......BLM, 2017

 Wetlands.....FWS National Wetlands Inventory Not Available



NSN. 7 6 4 3 0 1 6 3 5 4 6 1 6 NGA REF NO. US GSX24 K 7 0 9 3 0