


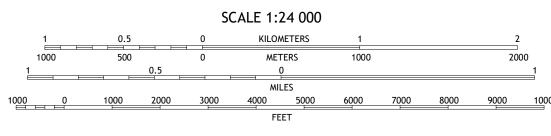
Produced by the United States Geological Survey



WV

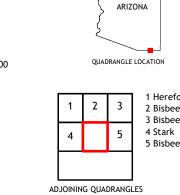
Grid Zone Designation 12R

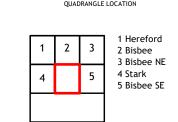
XV



CONTOUR INTERVAL 20 FEET NORTH AMERICAN VERTICAL DATUM OF 1988

This map was produced to conform with the National Geospatial Program US Topo Product Standard.





ROAD CLASSIFICATION

US Route

Secondary Hwy -

Interstate Route

Local Connector ——

Local Road

4WD