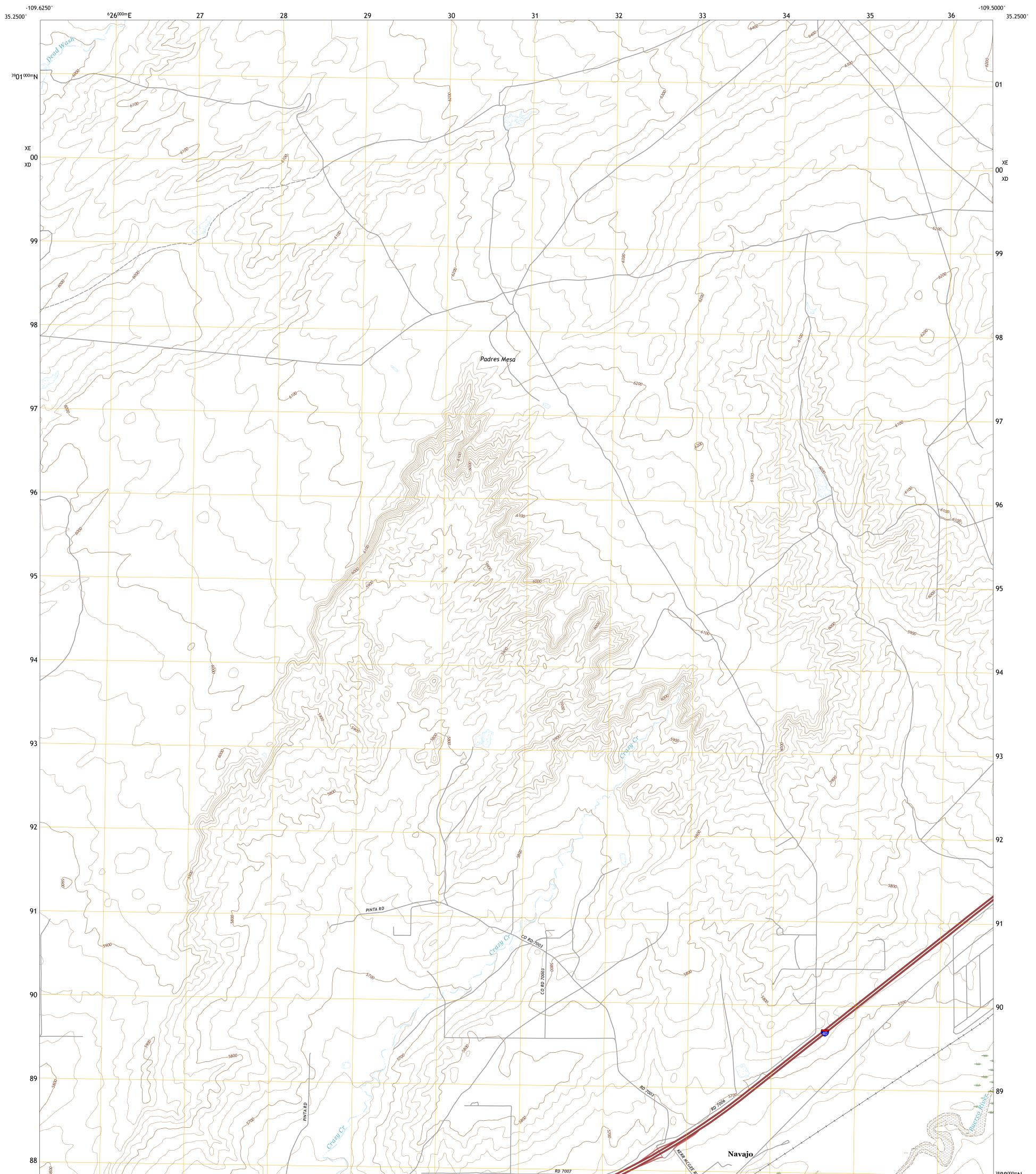
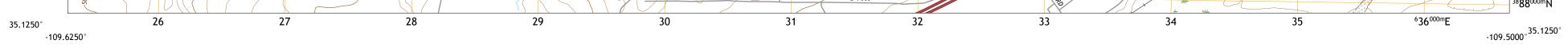


U.S. DEPARTMENT OF THE INTERIOR U.S. GEOLOGICAL SURVEY



NAVAJO NORTH QUADRANGLE ARIZONA - APACHE COUNTY 7.5-MINUTE SERIES





Produced by the United States Geological Survey North American Datum of 1983 (NAD83) World Geodetic System of 1984 (WGS84). Projection and 1 000-meter grid:Universal Transverse Mercator, Zone 125 This map is not a legal document. Boundaries may be generalized for this map scale. Private lands within government reservations may not be shown. Obtain permission before entering private lands.

 Imagery......NAIP, June 2015 - August 2015

 Roads......Naipersteine
 U.S. Census Bureau, 2018

 Names......GNIS, 2017

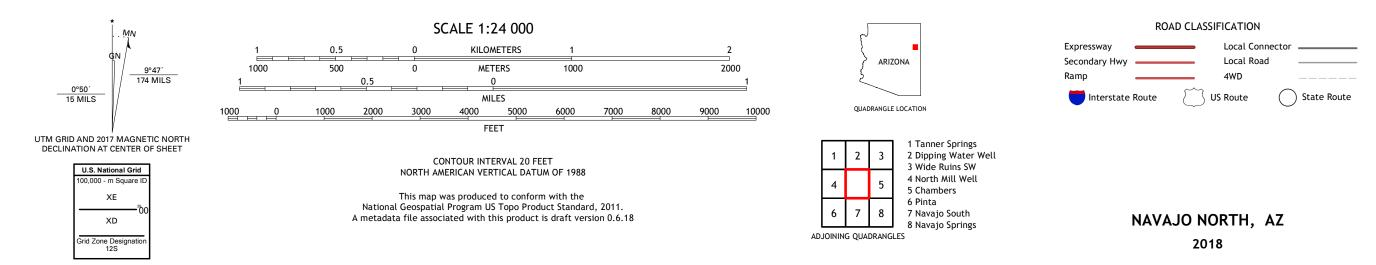
 Hydrography.....National Hydrography Dataset, 2005 - 2014

 Contours.....National Elevation Dataset, 1999

 Boundaries......Multiple sources; see metadata file 2016 - 2017

 Public Land Survey System.......BLM, 2017

 Wetlands......FWS National Wetlands Inventory 2005 - 2009



NSN. 7643016354708