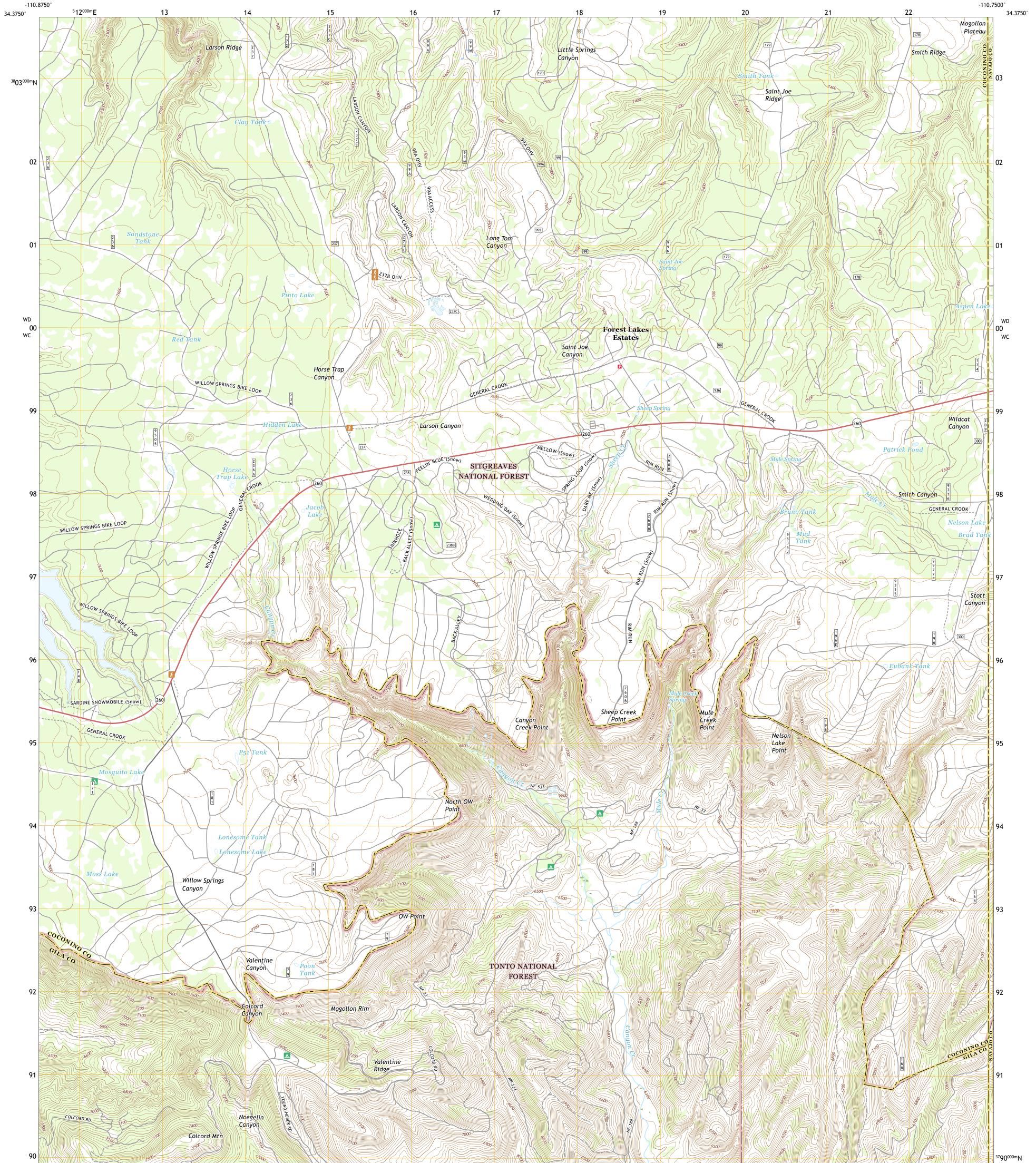


## U.S. DEPARTMENT OF THE INTERIOR U.S. GEOLOGICAL SURVEY



UTS STREET

O W POINT QUADRANGLE ARIZONA 7.5-MINUTE SERIES





Produced by the United States Geological Survey North American Datum of 1983 (NAD83) World Geodetic System of 1984 (WGS84). Projection and 1 000-meter grid:Universal Transverse Mercator, Zone 12S This map is not a legal document. Boundaries may be generalized for this map scale. Private lands within government reservations may not be shown. Obtain permission before entering private lands.

 Imagery......NAIP, June 2015 - August 2015

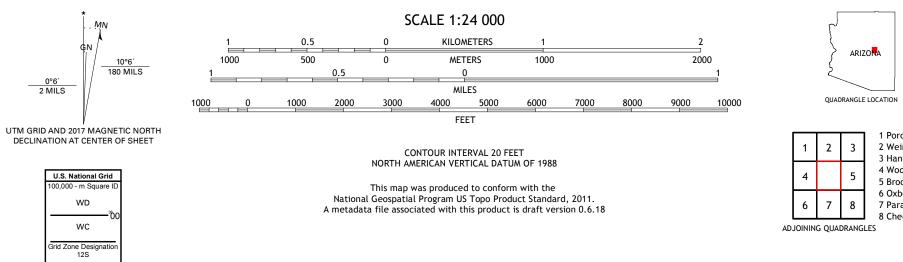
 Roads......U.S. Census Bureau, 2018

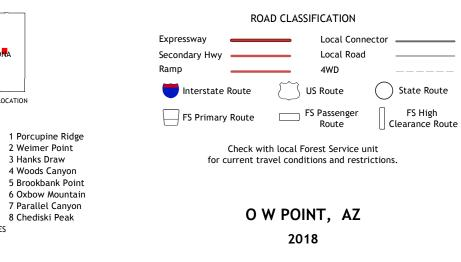
 Roads within US Forest Service Lands......FSTopo Data with limited Forest Service updates, 2014 - 2018

 Names.......GNIS, 1980 - 2013

 Hydrography

 \_\_\_\_\_0°6′ \_\_\_\_\_2 MILS





ARIZONA

3

5

3 Hanks Draw

## NSN. 76430163724K32680