
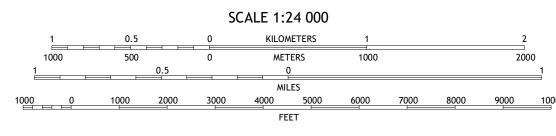


Produced by the United States Geological Survey



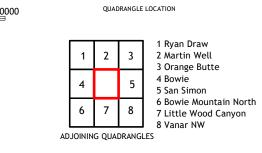
XA

Grid Zone Designation 12S



CONTOUR INTERVAL 10 FEET NORTH AMERICAN VERTICAL DATUM OF 1988

This map was produced to conform with the National Geospatial Program US Topo Product Standard.



ARIZONA

Secondary Hwy -

Interstate Route

Ramp

ROAD CLASSIFICATION

US Route

OLGA, AZ

2021

Local Connector ——

Local Road

4WD