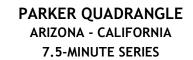
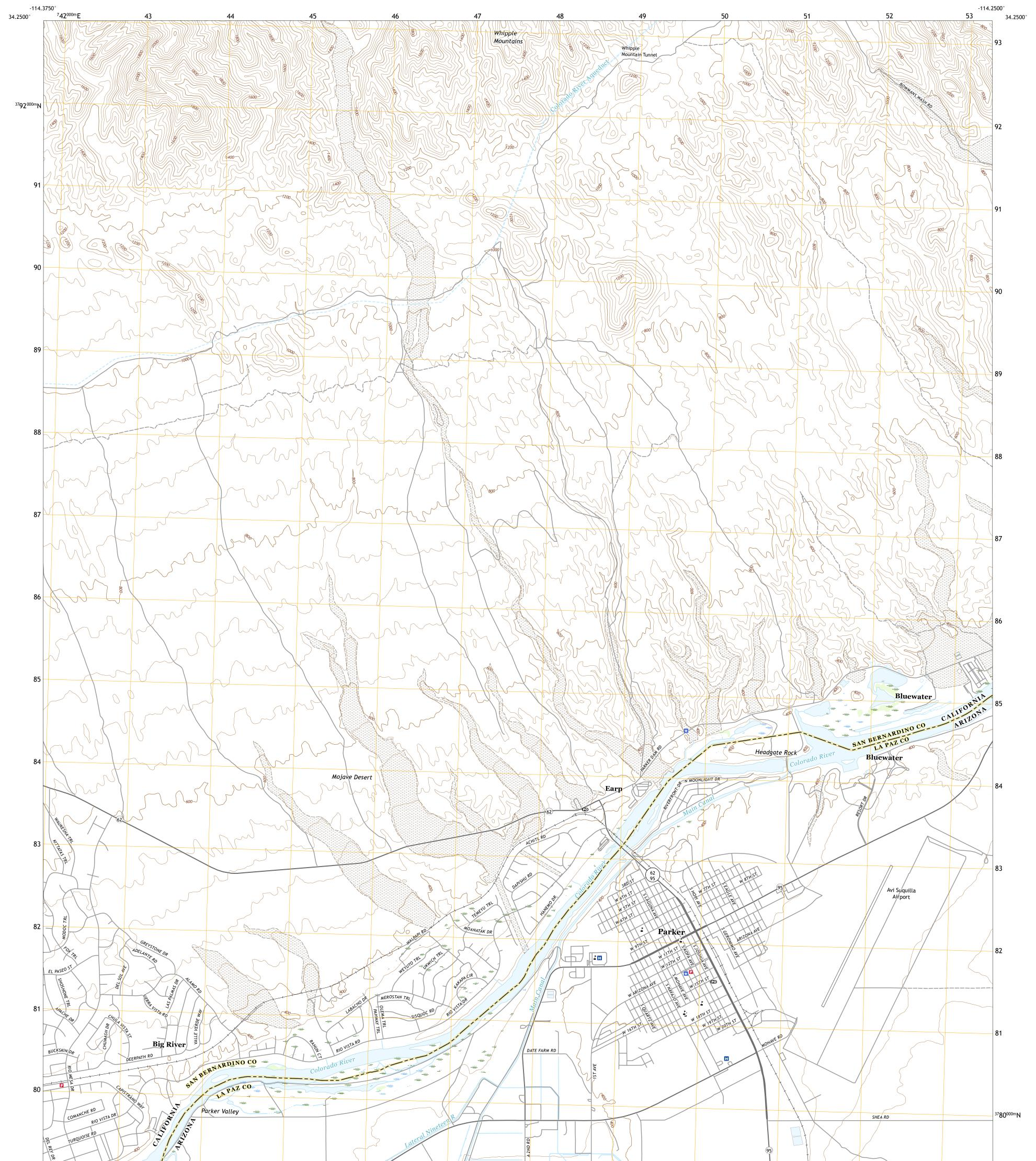


## U.S. DEPARTMENT OF THE INTERIOR U.S. GEOLOGICAL SURVEY










Produced by the United States Geological Survey North American Datum of 1983 (NAD83) World Geodetic System of 1984 (WGS84). Projection and 1 000-meter grid:Universal Transverse Mercator, Zone 11S This map is not a legal document. Boundaries may be generalized for this map scale. Private lands within government reservations may not be shown. Obtain permission before entering private lands.

Imagery......NAIP, June 2015 - October 2016Roads......U.S.CensusNames......GNIS, 1980 - 2018Hydrography.....National Hydrography Dataset, 2006 - 2015Contours....National Elevation Dataset, 2002 - 2006Boundaries.....Multiplesources; seePublic Land Survey System......BLM, 2017 - 2018Wetlands.....FWSNational WetlandsInventory1973 - 2012



## NSN. 7 6 4 3 0 1 6 3 5 4 7 9 7 NGA REF NO. US GSX24 K 3 4 2 3 8