


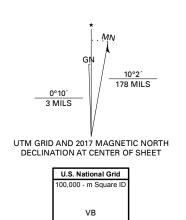
476<sup>000m</sup>E



65

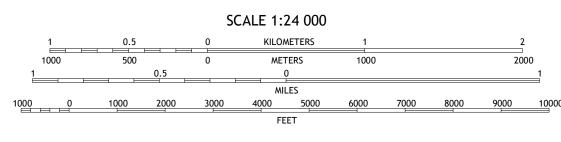
-111.3750°

32.6250°



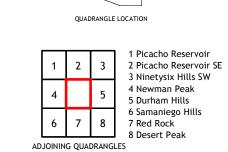
Grid Zone Designatio 12S

69



CONTOUR INTERVAL 40 FEET NORTH AMERICAN VERTICAL DATUM OF 1988

This map was produced to conform with the National Geospatial Program US Topo Product Standard, 2011. A metadata file associated with this product is draft version 0.6.18



ARIZONA

74