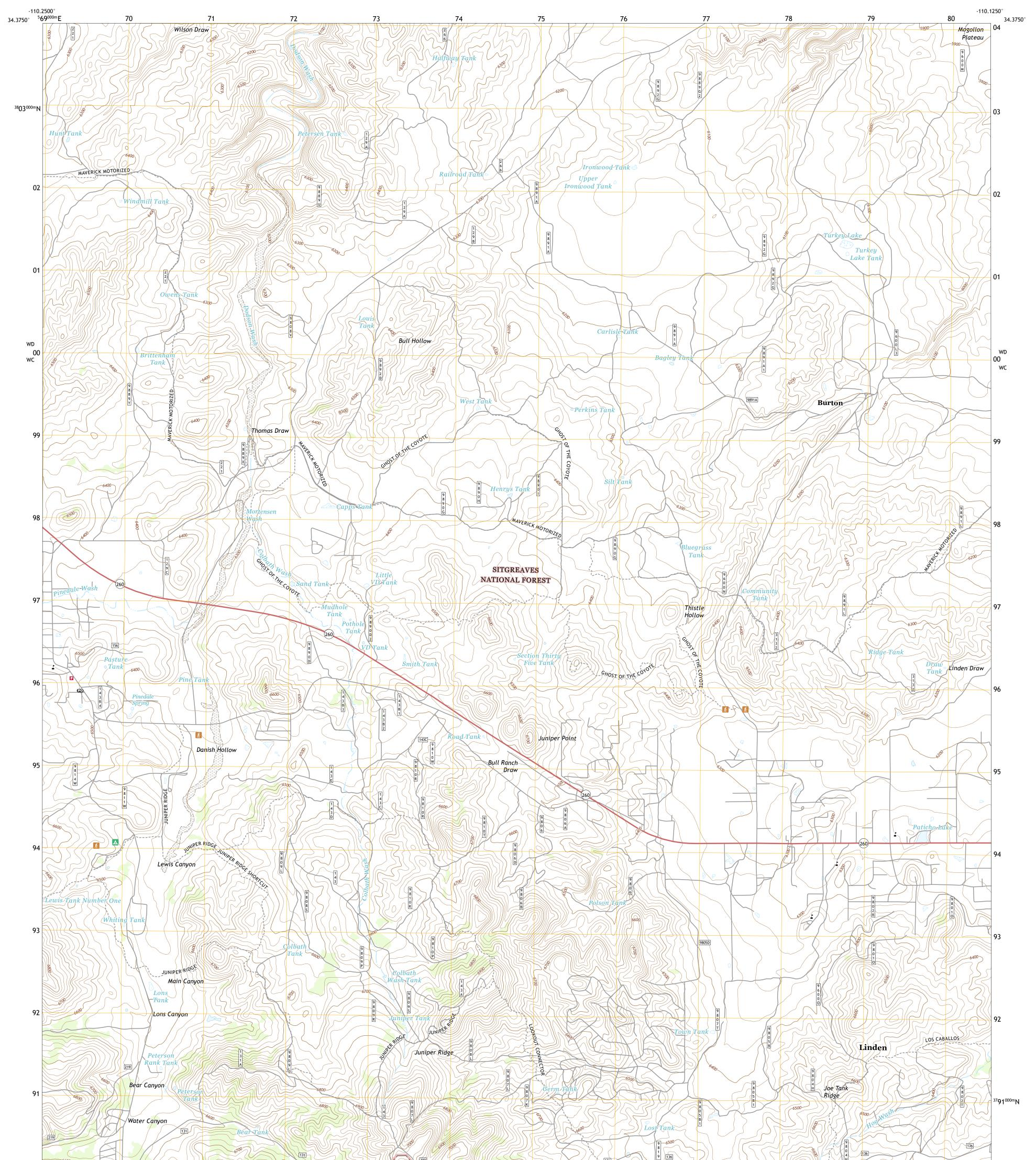




USSEST SEPARCE USSEST

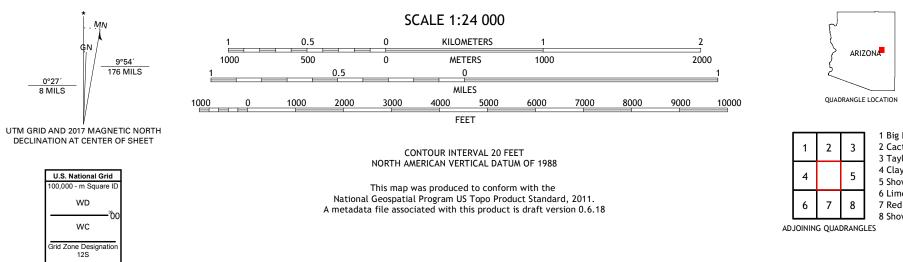
PINEDALE QUADRANGLE ARIZONA - NAVAJO COUNTY 7.5-MINUTE SERIES

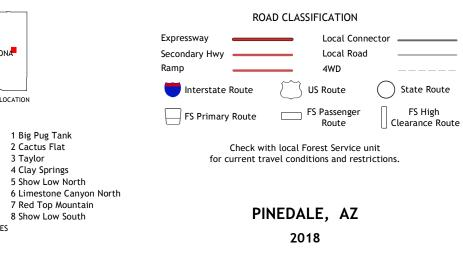




Produced by the United States Geological Survey North American Datum of 1983 (NAD83) World Geodetic System of 1984 (WGS84). Projection and 1 000-meter grid:Universal Transverse Mercator, Zone 12S This map is not a legal document. Boundaries may be generalized for this map scale. Private lands within government reservations may not be shown. Obtain permission before entering private lands.

Names......GNIS, 1980 - 2018 Hydrography......GNIS, 1980 - 2018 Contours......National Hydrography Dataset, 2005 - 2018 Boundaries.....Multiple sources; see metadata file 2016 - 2017 Public Land Survey System......BLM, 2017 Wetlands......BLM, 2017





ARIZONA

3

5

NSN. 7643016354871241