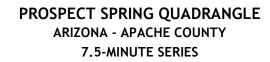
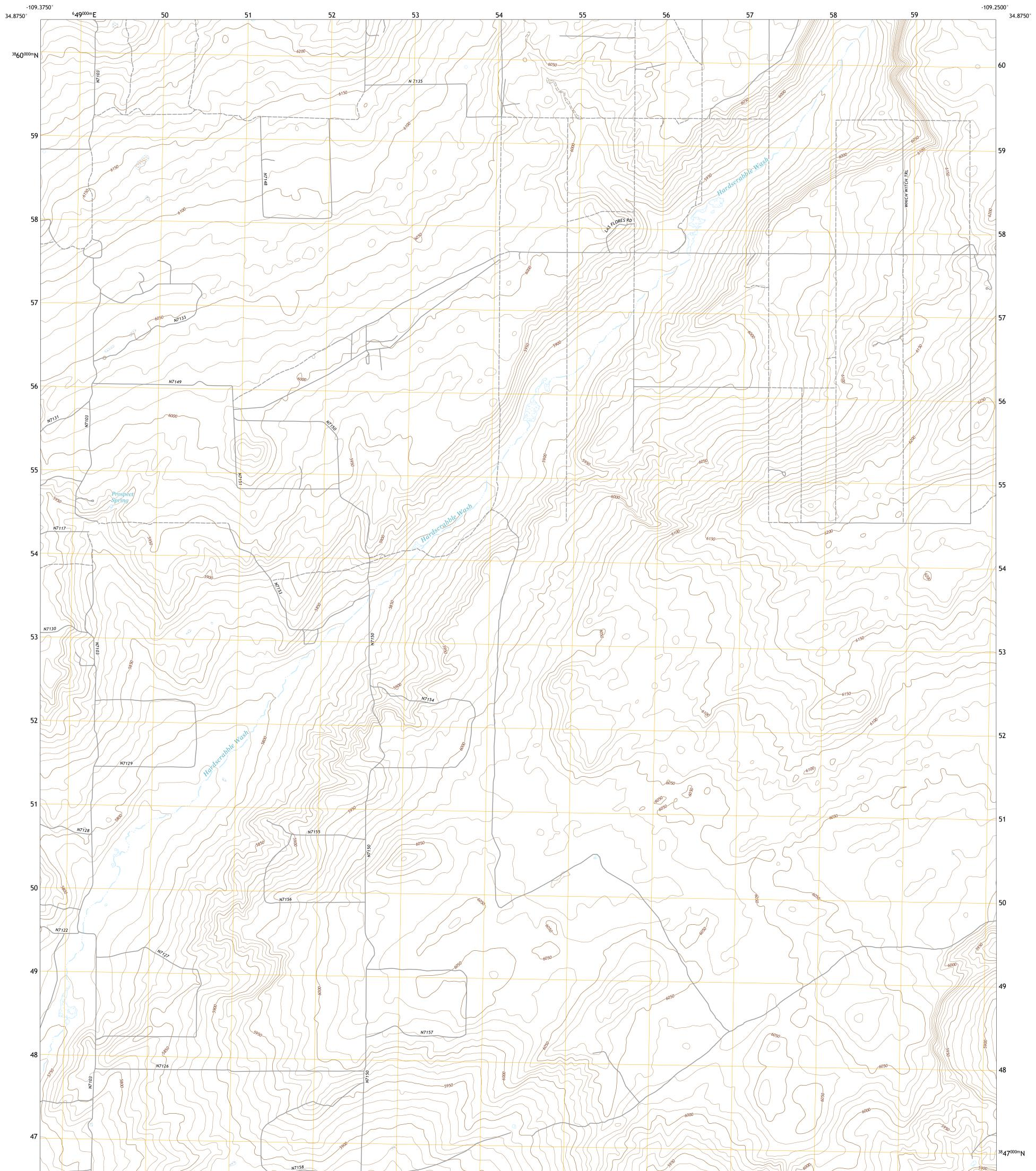


U.S. DEPARTMENT OF THE INTERIOR U.S. GEOLOGICAL SURVEY



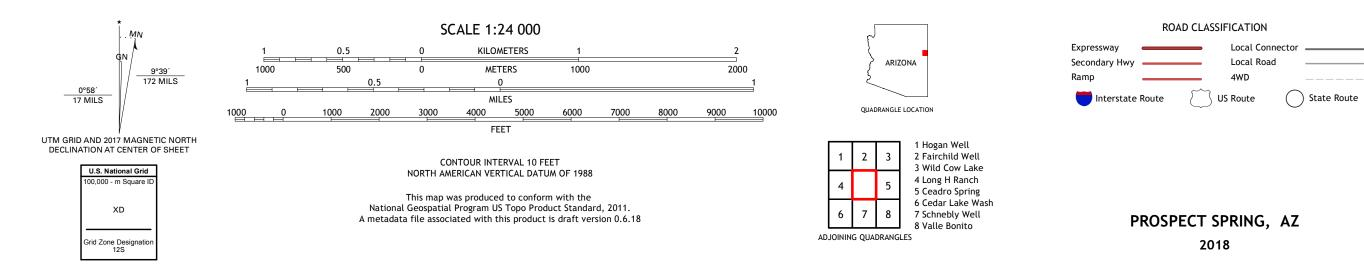






Produced by the United States Geological Survey North American Datum of 1983 (NAD83) World Geodetic System of 1984 (WGS84). Projection and 1 000-meter grid:Universal Transverse Mercator, Zone 125 This map is not a legal document. Boundaries may be generalized for this map scale. Private lands within government reservations may not be shown. Obtain permission before entering private lands.

Imagery......NAIP, June 2015 - August 2015 Roads......ORIS, 1980 - 2011 Names......GNIS, 1980 - 2011 Hydrography......GNIS, 1980 - 2011 Contours.....National Hydrography Dataset, 2002 - 2011 Contours.....National Elevation Dataset, 1999 Boundaries.....Multiple sources; see metadata file 2016 - 2017 Public Land Survey System.....BLM, 2017 Wetlands.....BLM, 2017



NSN. 7 6 4 3 0 1 6 3 5 4 8 9 8 NGA REF NO. US GSX24 K 3 6 5 3 7