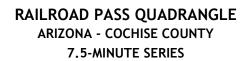
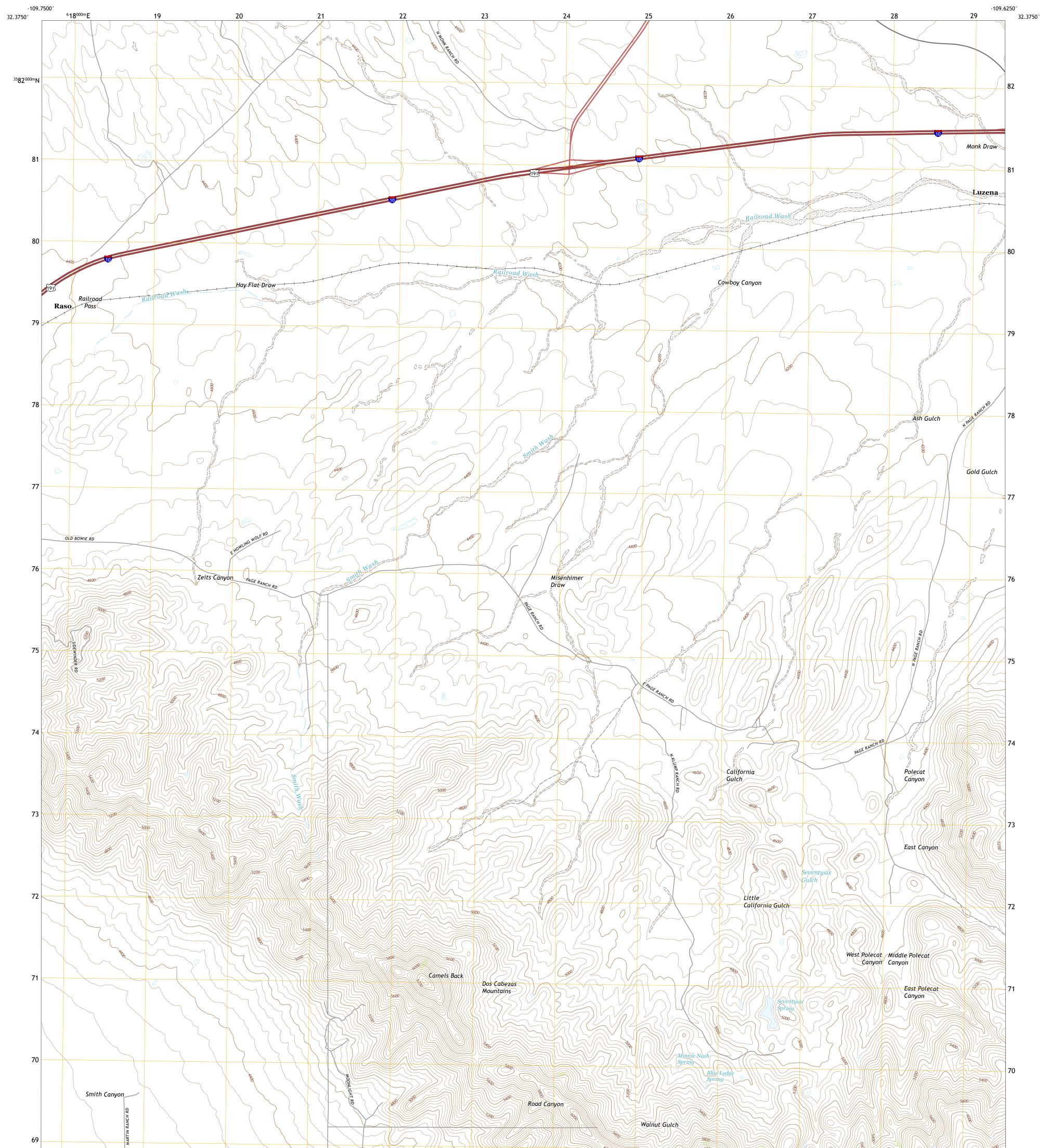


U.S. DEPARTMENT OF THE INTERIOR U.S. GEOLOGICAL SURVEY









Produced by the United States Geological Survey North American Datum of 1983 (NAD83) World Geodetic System of 1984 (WGS84). Projection and 1 000-meter grid:Universal Transverse Mercator, Zone 12S This map is not a legal document. Boundaries may be generalized for this map scale. Private lands within government reservations may not be shown. Obtain permission before entering private lands.

 Imagery......NAIP, June 2015 - October 2015

 Roads......U.S.
 Census
 Bureau,
 2018

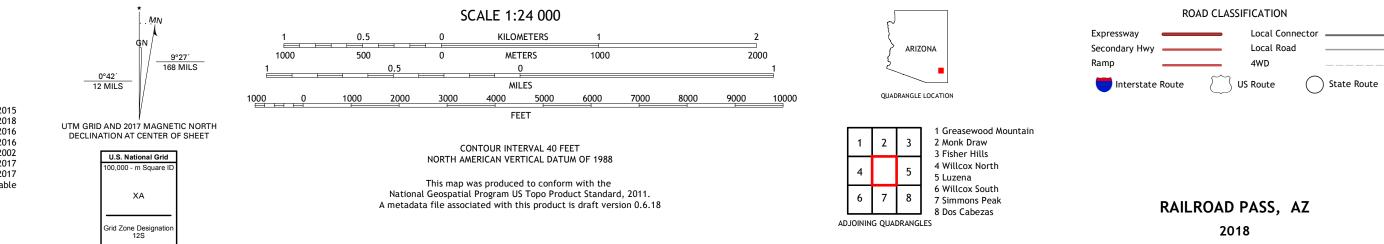
 Names......GNIS, 1980 - 2016

 Hydrography.....National Hydrography Dataset,
 2004 - 2016

 Contours.....National Elevation Dataset,
 2002

 Boundaries.....Multiple sources;
 see metadata
 file

 Public Land Survey System......FWS National Wetlands
 Inventory Not Available



NSN. 7 6 4 3 0 1 6 3 5 4 9 1 1 NGA REF NO. US GSX 2 4 K 3 6 9 1 8